


# The Alabama Climate Report

Brought to you by the Office of the Alabama Climatologist

Volume 5, Number 8, May 2015



Dr. John Christy, Alabama State Climatologist

Perhaps the most interesting thing we can say about the weather Alabama saw in May is about the weather we didn't see, which is to say the significant rain that fell just to our west.

We've seen the reports about the significant flooding in Texas and Oklahoma, but somewhat less about the heavy rainfall in Arkansas and Louisiana. It seems the worst of that rain dropped off in Mississippi, with only remnants left to sprinkle over Alabama.

Some of the rainfall amounts from May are staggering. The Weather Service station in Oklahoma City recorded 19.48 inches of rain for the month. Just across the line, Wichita Falls, TX, recorded 17 inches of rain, while south of Dallas the Camp Mabry station in Austin recorded 17.59 inches for the month.

The attached map shows a broad area of Oklahoma, north Texas and Arkansas, where more than 20 inches of rain were recorded by radar and other instruments.

But the worst of that didn't cross the Mississippi River. Shreveport got 10.97 inches and Baton Rouge 11.17, but that fell off to 7.06 inches by the time it got to Jackson, MS, and only 2.16 inches in Meridian, MS. (Although Tupelo got 9.09 inches.)

Mobile got 8 inches of rain in May, which was almost 3 inches more than normal for the month. Decatur reported a couple of flash flooding incidents, but saw only 5.95 inches of rain — about an inch and a half more than normal for the month.

Other May rainfall across the state shows how spotty things were this far east:

Tuscaloosa 2.32" (- 1.66") Anniston 2.53" (-1.73") 2.56" (-2.43") Birmingham Auburn 2.77" (M) Troy 3.09" (- 0.59") Muscle Shoals 4.21" (-0.91") Montgomery 4.34" (+0.80") Huntsville 5.08" (-0.03") Gadsden 5.42" (M) Dothan 5.42" (+ 1.86) - John Christy

# U.S. Drought Monitor

# Alabama



#### June 2, 2015 (Released Thursday, Jun. 4, 2015)

Valid 7 a.m. EST

#### Drought Conditions (Percent Area) None 00-04 01-04 02-04 03-04 04 96.74 3.26 0.00 0.00 0.00 0.00 Current Last Week 76.69 23.31 0.00 0.00 0.00 0.00 6050016 3 Months Ago 44.39 55.61 14.67 0.00 0.00 0.00 3/3/2018 Start of Calendar Year 12/39/2014 62.49 37.51 3.77 0.00 0.00 0.00 Start of Water Year \$700014 17.21 82.79 26.99 1.25 0.00 0.00 One Year Ago 87.14 12.86 0.65 0.00 0.00 0.00 030014

#### Intensity:



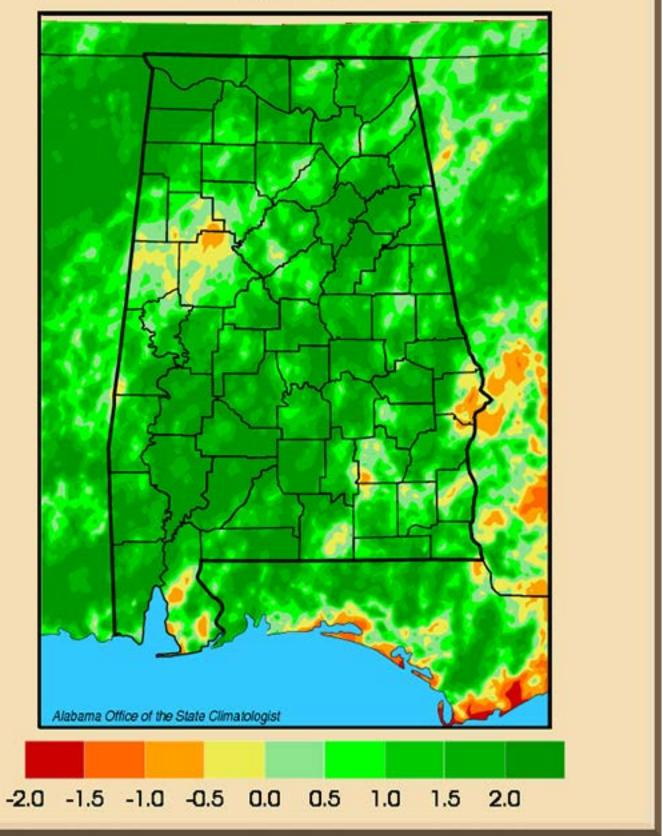
The Drought Monitor focuses on broad-scale conditions. Local conditions may vary. See accompanying text summary for forecast statements.

Author: David Miskus NOAA/NWS/NCEP/CPC



http://droughtmonitor.unl.edu/

### Lawn-and-Garden Moisture Index for June 3, 2015



# Alabama Monthly Climate Summaries May 2014

Alabama	Month	1
		٠

May 2014

	Station Began	May Mean May Norm	May Hi Temp Record Hi	May Low Temp Record Low	Total Precip. Normal Prec.	Wettest May Driest May	Heaviest Day Record Day
Anniston	2/1903	72.1° 69.4°	89° 5/11/15 98° 5/16/62	45° 5/2/15 34° 5/13/60	2.53* 4.16*	8.59° 1983 1.81° 1977	1.35° 5/27-28/15 3.32° 5/19/83
Auburn	1/1893	68.6° 71.7°	88° 5/14/15 98° 5/27/1911	48°# 5/9/15 35° 5/13/60	2.77* 3.75*	10.33" 1915 0.36" 1914	1.09" 5/26/15 4.53" 5/7/15
Birmingham	1/1930	72.4° 70.4°	90° 5/10/15 99° 5/28/62	47° 5/2/15 36° 5/4/71	2.56* 4.83*	9.57" 1983 0.88" 2000	1.04° 5/27-28/15 3.85° 5/6/67
Brewton	4/1977	72.7° 70.9°	90.9° 5/20/15 100° 5/26/33	44.9° 5/2/15 34° 5/4/71	5.69" 5.56"	15.97" 1991 0.85" 1988	1.66" 5/20/15 5.00"+ 5/10/95
Calera	9/1900	72.6° 69.5°	90° 5/10/15 98° 5/21/62	59° 5/2/15 31° 5/13/60	4.24* 4.02*	9.99° 2003 0.34° 1977	1.99° 5/27-28/15 3.65° 5/12/12
Clanton	2/1893	70.3° 70.5°	88.5° 5/10/15 99°+ 5/31/45	44.3° 5/2/15 33° 5/13/60	6.39" 4.36"	13.26" 1991 0.57" 1977	2.63* 5/27/15 3.75* 5/20/46
Courtland		69.4° M	88.6° 5/10/15 M	44.4° 5/2/15 M	4.25* M	M M	1.57* 5/27/15 M
Cullman	7/1907	68.1° M	86.9° 5/10/15 M	41.3° 5/2/15 M	3.71* M	M M	1.12" 5/27/15 M
Decatur	2/1880	69.7° 70.2°	87° 5/10/15 100° 3/31/14	42° 5/1/15 34° 5/2/1909	5.95* 3.87*	8.44° 1907 0.15° 1941	1.52° 5/27-28/15 3.50° 5/29/1912
Dothan	2/1902	75.8° 74.6°	94° 5/10/15 104° 5/30/37	49° 5/2/15 44° 5/5/54	5.42* 3.37*	8.73" 1947 0.45" 1962	1.71° 5/25-28/15 4.10° 5/12/1903
Fairhope	8/1917	73.6° 73.3°	89° 5/21/15 98° 5/27/53	45.5° 5/2/15 43° 5/13/60	2.58* 5.60*	13.75" 1991 0.31" 1988	0.85* 5/28/15 6.54* 5/20/81
Gadsden	7/1893	64.5° 68.4°	86° 5/19/15 99° 5/24/70	43°# 5/9/15 33° 5/13/60	5.42* 4.59*	7.75° 1973 1.43° 2000	2.34° 5/27/15 3.22° 5/22/67
Gainesville Lock	6/1948	70.7° 70°	89.3° 5/10/15 97° 5/31/77	45.4° 5/2/15 38° 5/5/86	2.84* 4.43*	12.17" 1978 0.12" 2000	0.92* 5/27/15 5.12* 5/1/78
Greensboro	2/1890	70.8° 71.9°	89.3° 5/10/15 98+° 5/24/96	42.8° 5/2/15 37°+ 5/10/66	4.53* 4.47*	10.30" 1991 0.81" 1992	1.59° 5/28/15 4.10° 5/18/30
Highland Home	3/1892	72.0° 70.7°	88.3° 5/10/15 98° 5/22/62	52.2° 5/2/15 40° 5/13/81	3.09" 4.05"	9.61" 1976 0.44" 2000	0.88° 5/28/15 4.46° 5/4/78
Huntsville	1/1959	72.8° 69.2°	92° 5/10/15 96° 5/20/1960	45° 5/2/15 36° 5/3/71	5.08* 5.04*	11.88" 1983 0.78" 2007	2.15" 5/27/15 4.64" 5/16/80

	Station Began	May Mean May Norm	May Hi Temp Record Hi	May Low Temp Record Lo	Total Precip Normal Prec		Heaviest Day Record Day
Mobile 3	/1900	75.1° 73.5°	90° 5/20-21/15 100°+ 5/27/53	47° 5/2/15 43° 5/13/60	8.05" 6.10"	15.08" 1980 0.36" 1996	3.64" 5/16/15 7.96" 5/5/81
Montgomery 6	v1948	75.0° 72.3°	93° 5/10/15 98° 5/27/53	47° 5/2/15 40° 5/4/71	4.34" 4.14"	12.01" 1978 0.68" 1995	1.35" 5/25-26/15 5.23" 5/9/78
Muscle Shoals 12	/1940	70.5° 68.8°	90° 5/10/15 99° 5/29/41	44° 5/2/15 36°+ 5/4/71	4.21" 5.30"	11.86" 1983 1.18" 1987	1.49° 5/24-25/15 3.32° 5/17/80
Russellville 9	/1953	67.7° 66.3°	87.6° 5/10/15 95°+ 5/27/00	39.3° 5/1/15 31°+ 5/4/76	7.64" 5.87"	18.37" 1991 0.62" 1987	2.70" 5/27/15 6.10" 5/8/84
Scottsboro 10	v1891	68.6° 68.1°	88.3° 5/10/15 97° 5/29/41	39.6° 5/1/15 32° 5/4/71	4.88" 5.02"	9.81° 1983 1.27° 1992	1.57° 5/27/15 5.00° 5/3/97
Selma 1	/1895	71.5° 71.8°	91.8° 5/10/15 100° 5/27/53	42.2° 5/2/15 40° 5/7/44	5.20" 3.71"	9.01" 1991 0.10" 1977	1.95" 5/28/15 3.40" 5/4/57
Talladega 2	/1888	70.8° 70.0°	89.1° 5/10/15 96°+ 5/25/96	43.2° 5/2/15 32° 5/4/71	5.19" 4.71"	11.72" 1983 1.55" 1995	3.01° 5/27/15 5.22° 5/19/83
Thomasville 9	/1891	70.8° 72.1°	90° 5/10/15 99° 5/31/37	42.3° 5/2/15 38° 5/13/60	6.53" 4.75"	12.04" 1980 0.64" 1988	0.86" 5/28/15 5.07" 5/1/40
Troy 6	/1908	73.5° 71.2°	92° 5/14/15 99° 5/30/37	44° 5/2/15 38° 5/4/71	3.09" 3.73"	9.57" 1976 0.14" 1977	0.97° 5/28/15 4.65° 5/6/53
Tuscaloosa 6	1948	72.9° 71.9°	91° 5/10/15 98° 5/31/51	46° 5/2/15 36° 5/4/76	2.32" 4.55"	11.13" 1976 0.44" 2000	1.01° 5/27-28/18 3.91° 5/1/58
Valley Head 1	/1893	67.6° 68.4°	86.1° 5/10/15 94°+ 5/29/62	38° 5/1/15 29°+ 5/4/76	2.87" 4.70"	8.63" 1978 1.08" 1992	0.73° 5/16/15 4.19° 5/3/97
Statewide May 2 May N		71.30° 70.52°	94° Dothan 104 Dothan	31.1° Russellville 29° Valley Head	4.54" 4.59"	18.37" Russellville 0.10" Selma	7.28" Mobile 9.60" Brewton

### hly Climate Summaries

M: Data is missing or not available \*New Record #This data is missing this month due to an instrument malfunction

^ This record differs from long-term data in the AOSC climate database: http://nsstc.uah.edu/alclimate/climate/daily\_climate\_and\_normals.php

May/June 2015 Alabama Climate Report \* Office of the Alabama Climatologist \* http://nsste.uah.edu/aose/ The University of Alabama in Huntsville

### Community Collaborative Rain, Hail & Snow Network (CoCoRAHS)

**New Local Climate Records<sup>1</sup>** May 2015

### Precipitation, Daily

Record         Year         Record         Record           15 May 2015         1.50         2008-05-15         1.10         65           MOBILE DTWN AIRPORT         1.58         1967-05-15         1.14         66           16 May 2015         CLAIBORNE L&D         1.70         2008-05-16         0.85         62           MOBILE REG. AIRPORT         3.63         1969-05-16         3.08         67           WALLACE 2 E         1.16         1983-05-16         1.15         74           17 May 2015         ATMORE         1.06         2008-05-17         0.97         75           TALLAPOOSA WTR PLT         1.95         1983-05-17         1.28         37           19 May 2015         ADDISON         1.19         2014-05-19         1.03         77           21 May 2015         BAY MINETTE         4.00         1965-05-24         3.45         101           BESSEMER 3 WSW         1.22         1997-05-24         0.82         38           25 May 2015         MONTGOMERY AIRPT         0.90         1980-05-25         0.65         78           JORDAN DAM         1.03         1971-05-26         0.65         78           LAY DAM         1.62         1982-05-26 <th></th> <th>New</th> <th>Previous</th> <th>Previous</th> <th>Period of</th>		New	Previous	Previous	Period of
CHATÓM         1.50         2008-05-15         1.10         65           MOBILE DTWN AIRPORT         1.58         1967-05-15         1.14         66           16 May 2015         1.70         2008-05-16         0.85         62           MOBILE REG. AIRPORT         3.63         1969-05-16         3.08         67           WALLACE 2 E         1.16         1983-05-16         1.15         74           17 May 2015         ATMORE         1.06         2008-05-17         0.97         75           ATMORE         1.06         2008-05-17         0.97         75         75           ADDISON         1.19         2014-05-19         1.03         77           21 May 2015         GENEVA NUMBER 2         0.55         1989-05-21         0.40         39           24 May 2015         BAY MINETTE         4.00         1965-05-24         3.45         101           BESSEMER 3 WSW         1.22         1997-05-25         0.65         67           26 May 2015         MONTGOMERY AIRPT         0.90         1980-05-25         0.65         78           JORDAN DAM         1.03         1971-05-26         0.65         78           LAY DAM         1.62         1982-05-26<		Record	Year	Record	Record
MOBILE DTWN AIRPORT         1.58         1967-05-15         1.14         66           16 May 2015         1.70         2008-05-16         0.85         62           MOBILE REG. AIRPORT         3.63         1969-05-16         3.08         67           WALLACE 2 E         1.16         1983-05-16         1.15         74           17 May 2015           0.97         75           TALLAPOOSA WTR PLT         1.95         1983-05-17         1.28         37           19 May 2015           0.97         75           GENEVA NUMBER 2         0.55         1989-05-21         0.40         39           24 May 2015           1965-05-24         3.45         101           BESSEMER 3 WSW         1.22         1997-05-26         0.65         78           MONTGOMERY AIRPT         0.90         1980-05-25         0.65         67           26 May 2015           1.33         1971-05-26         0.65         78           MONTGOMERY AIRPT         0.90         1980-05-25         0.65         67         78           JORDAN DAM         1.03         1971-05-26         0.54         66					
16 May 2015         CLAIBORNE L&D       1.70       2008-05-16       0.85       62         MOBILE REG. AIRPORT       3.63       1969-05-16       3.08       67         WALLACE 2 E       1.16       1983-05-16       1.15       74         17 May 2015       1.06       2008-05-17       0.97       75         TALLAPOOSA WTR PLT       1.95       1983-05-17       1.28       37         19 May 2015       1.19       2014-05-19       1.03       77         21 May 2015       6ENEVA NUMBER 2       0.55       1989-05-21       0.40       39         24 May 2015       6ENEVA NUMBER 2       0.55       1989-05-24       0.45       101         BESSEMER 3 WSW       1.22       1997-05-24       0.82       38         25 May 2015       0.90       1980-05-25       0.65       67         26 May 2015       0.90       1980-05-26       0.65       78         JORDAN DAM       1.03       1971-05-26       0.65       78         LAY DAM       1.62       1982-05-26       1.47       78         MITCHELL DAM       1.89       1963-05-26       0.57       74         VBE DNTWN AIRPRT       1.13       1951-05-26	CHATOM			1.10	65
CLAIBORNE L&D         1.70         2008-05-16         0.85         62           MOBILE REG. AIRPORT         3.63         1969-05-16         3.08         67           WALLACE 2 E         1.16         1983-05-16         1.15         74           17 May 2015	MOBILE DTWN AIRPORT	1.58	1967-05-15	1.14	66
MOBILE REG. AIRPORT         3.63         1969-05-16         3.08         67           WALLACE 2 E         1.16         1983-05-16         1.15         74           17 May 2015					
WALLACE 2 E         1.16         1983-05-16         1.15         74           17 May 2015         1.06         2008-05-17         0.97         75           ATMORE         1.06         2008-05-17         1.28         37           19 May 2015         1.95         1983-05-17         1.28         37           19 May 2015         1.19         2014-05-19         1.03         77           21 May 2015         0.55         1989-05-21         0.40         39           24 May 2015         0.55         1989-05-24         0.82         38           25 May 2015         0.90         1980-05-25         0.65         67           26 May 2015         0.90         1980-05-26         0.65         78           JORDAN DAM         1.03         1971-05-26         0.65         78           LAY DAM         1.62         1982-05-26         1.47         78           MITCHELL DAM         1.89         1963-05-26         1.05         78           LAY DAM         1.62         1982-05-26         0.46         47           RUSSELLVILLE No. 2         3.00         1991-05-26         0.54         66           PINE APPLE         0.80         1981-05-26	CLAIBORNE L&D	1.70	2008-05-16	0.85	62
17 May 2015         ATMORE       1.06       2008-05-17       0.97       75         TALLAPOOSA WTR PLT       1.95       1983-05-17       1.28       37         19 May 2015       1.19       2014-05-19       1.03       77         21 May 2015       0.55       1989-05-21       0.40       39         24 May 2015       0.55       1989-05-21       0.40       39         24 May 2015       0.55       1989-05-24       3.45       101         BESSEMER 3 WSW       1.22       1997-05-24       0.82       38         25 May 2015       0.90       1980-05-25       0.65       67         26 May 2015       0.90       1980-05-26       0.65       78         JORDAN DAM       1.03       1971-05-26       0.65       78         LAY DAM       1.62       1982-05-26       1.47       78         MITCHELL DAM       1.89       1963-05-26       1.05       78         LAY DAM       1.62       1982-05-26       0.54       66         PINE APPLE       0.80       1981-05-26       0.54       66         PINE APPLE       0.80       1981-05-26       0.87       74         WETUMPKA <td< td=""><td>MOBILE REG. AIRPORT</td><td>3.63</td><td>1969-05-16</td><td>3.08</td><td>67</td></td<>	MOBILE REG. AIRPORT	3.63	1969-05-16	3.08	67
ATMORE       1.06       2008-05-17       0.97       75         TALLAPOOSA WTR PLT       1.95       1983-05-17       1.28       37         19 May 2015	WALLACE 2 E	1.16	1983-05-16	1.15	74
TALLAPOOSA WTR PLT       1.95       1983-05-17       1.28       37         19 May 2015       1.19       2014-05-19       1.03       77         21 May 2015       0.55       1989-05-21       0.40       39         24 May 2015       0.55       1989-05-24       3.45       101         BESSEMER 3 WSW       1.22       1997-05-24       0.82       38         25 May 2015       0.90       1980-05-25       0.65       67         MONTGOMERY AIRPT       0.90       1980-05-26       0.65       78         JORDAN DAM       1.03       1971-05-26       0.65       78         LAY DAM       1.62       1982-05-26       1.47       78         MITCHELL DAM       1.89       1963-05-26       1.05       78         MOBILE DNTWN AIRPRT       1.13       1951-05-26       0.54       66         PINE APPLE       0.80       1981-05-26       0.87       74         WETUMPKA       2.10       1963-05-26       0.87       74         WETUMPKA       2.10       1963-05-26       0.85       121         27 May 2015       201       1960-05-27       1.49       74         HUNTSVILLE INTL AIRPT       2.15	17 May 2015				
19 May 2015         ADDISON       1.19       2014-05-19       1.03       77         21 May 2015       GENEVA NUMBER 2       0.55       1989-05-21       0.40       39         24 May 2015       BAY MINETTE       4.00       1965-05-24       3.45       101         BESSEMER 3 WSW       1.22       1997-05-24       0.82       38         25 May 2015       MONTGOMERY AIRPT       0.90       1980-05-25       0.65       67         26 May 2015       JORDAN DAM       1.03       1971-05-26       0.65       78         JORDAN DAM       1.03       1971-05-26       1.47       78         MITCHELL DAM       1.89       1963-05-26       1.05       78         MOBILE DNTWN AIRPRT       1.13       1951-05-26       0.46       47         RUSSELLVILLE NO. 2       3.00       1991-05-26       0.87       74         WETUMPKA       2.10       1963-05-27       1.49       74         WALLACE 2 E       1.04       1991-05-26       0.85       121         27 May 2015       I       1.55       1960-05-27       1.49       74         HUNTSVILLE INTL AIRPT       2.15       1973-05-27       1.50       56	ATMORE	1.06	2008-05-17	0.97	75
ADDISON       1.19       2014-05-19       1.03       77         21 May 2015       GENEVA NUMBER 2       0.55       1989-05-21       0.40       39         24 May 2015       BAY MINETTE       4.00       1965-05-24       3.45       101         BESSEMER 3 WSW       1.22       1997-05-24       0.82       38         25 May 2015       MONTGOMERY AIRPT       0.90       1980-05-25       0.65       67         26 May 2015       JORDAN DAM       1.03       1971-05-26       0.65       78         JORDAN DAM       1.03       1971-05-26       0.65       78         MAY DAM       1.62       1982-05-26       1.47       78         MITCHELL DAM       1.89       1963-05-26       0.54       66         PINE APPLE       0.80       1981-05-26       0.46       47         RUSSELLVILLE No. 2       3.00       1991-05-26       0.87       74         WETUMPKA       2.10       1963-05-27       0.46       47         RUSSELLVILLE INTL AIRPT       2.15       1973-05-27       1.49       74         WETUMPKA       2.10       1963-05-28       1.68       123         OPELIKA       2.40       1996-05-28       1	TALLAPOOSA WTR PLT	1.95	1983-05-17	1.28	37
21 May 2015       0.55       1989-05-21       0.40       39         24 May 2015       8AY MINETTE       4.00       1965-05-24       3.45       101         BESSEMER 3 WSW       1.22       1997-05-24       0.82       38         25 May 2015	19 May 2015				
GENEVA NUMBER 2       0.55       1989-05-21       0.40       39         24 May 2015       BAY MINETTE       4.00       1965-05-24       3.45       101         BESSEMER 3 WSW       1.22       1997-05-24       0.82       38         25 May 2015	ADDISON	1.19	2014-05-19	1.03	77
24 May 2015           BAY MINETTE         4.00         1965-05-24         3.45         101           BESSEMER 3 WSW         1.22         1997-05-24         0.82         38           25 May 2015	21 May 2015				
BAY MINETTE         4.00         1965-05-24         3.45         101           BESSEMER 3 WSW         1.22         1997-05-24         0.82         38           25 May 2015	<b>GENEVA NUMBER 2</b>	0.55	1989-05-21	0.40	39
BESSEMER 3 WSW         1.22         1997-05-24         0.82         38           25 May 2015         0.90         1980-05-25         0.65         67           26 May 2015         0.90         1980-05-25         0.65         78           JORDAN DAM         1.03         1971-05-26         0.65         78           LAY DAM         1.62         1982-05-26         1.47         78           MITCHELL DAM         1.89         1963-05-26         0.54         66           PINE APPLE         0.80         1981-05-26         0.46         47           RUSSELLVILLE No. 2         3.00         1991-05-26         0.87         74           WETUMPKA         2.10         1963-05-26         0.87         74           WETUMPKA         2.10         1963-05-26         0.85         121           27 May 2015         210         1963-05-27         1.49         74           HUNTSVILLE INTL AIRPT         2.15         1973-05-27         1.50         56           28 May 2015         2008-05-28         1.42         65         65           GREENSBORO         2.03         1896-05-28         1.68         123           OPELIKA         2.40         1996-05-2	24 May 2015				
25 May 2015         0.90         1980-05-25         0.65         67           26 May 2015         1.03         1971-05-26         0.65         78           JORDAN DAM         1.03         1971-05-26         0.65         78           LAY DAM         1.62         1982-05-26         1.47         78           MITCHELL DAM         1.89         1963-05-26         1.47         78           MOBILE DNTWN AIRPRT         1.13         1951-05-26         0.54         66           PINE APPLE         0.80         1981-05-26         0.46         47           RUSSELLVILLE No. 2         3.00         1991-05-26         0.87         74           WETUMPKA         2.10         1963-05-26         0.85         121           27 May 2015         210         1963-05-27         1.49         74           HUNTSVILLE INTL AIRPT         2.15         1973-05-27         1.50         56           28 May 2015         203         1896-05-28         1.42         65           GREENSBORO         2.03         1896-05-28         1.68         123           OPELIKA         2.40         1996-05-28         1.62         57           29 May 2015         2400	BAY MINETTE	4.00	1965-05-24	3.45	101
MONTGOMERY AIRPT         0.90         1980-05-25         0.65         67           26 May 2015         JORDAN DAM         1.03         1971-05-26         0.65         78           JORDAN DAM         1.62         1982-05-26         1.47         78           MITCHELL DAM         1.89         1963-05-26         1.47         78           MITCHELL DAM         1.89         1963-05-26         1.47         78           MOBILE DNTWN AIRPRT         1.13         1951-05-26         0.54         66           PINE APPLE         0.80         1981-05-26         0.46         47           RUSSELLVILLE No. 2         3.00         1991-05-26         0.87         74           WETUMPKA         2.10         1963-05-26         0.85         121           27 May 2015         210         1963-05-27         1.49         74           HUNTSVILLE INTL AIRPT         2.15         1973-05-27         1.50         56           28 May 2015         1.65         1960-05-28         1.42         65           GREENSBORO         2.03         1896-05-28         1.68         123           OPELIKA         2.40         1996-05-28         1.05         58           RUSSELLVILLE	BESSEMER 3 WSW	1.22	1997-05-24	0.82	38
26 May 2015         JORDAN DAM         1.03         1971-05-26         0.65         78           LAY DAM         1.62         1982-05-26         1.47         78           MITCHELL DAM         1.89         1963-05-26         1.05         78           MOBILE DNTWN AIRPRT         1.13         1951-05-26         0.54         66           PINE APPLE         0.80         1981-05-26         0.46         47           RUSSELLVILLE No. 2         3.00         1991-05-26         0.87         74           WALLACE 2 E         1.04         1991-05-26         0.87         74           WETUMPKA         2.10         1963-05-26         0.85         121           27 May 2015         7         74         74           ATHENS         1.65         1960-05-27         1.49         74           HUNTSVILLE INTL AIRPT         2.15         1973-05-27         1.50         56           28 May 2015         75         75         76         76           BELLE MINA         1.70         2008-05-28         1.42         65           GREENSBORO         2.03         1896-05-28         1.68         123           OPELIKA         2.40         1996-05-28	25 May 2015				
JORDAN DAM         1.03         1971-05-26         0.65         78           LAY DAM         1.62         1982-05-26         1.47         78           MITCHELL DAM         1.89         1963-05-26         1.05         78           MOBILE DNTWN AIRPRT         1.13         1951-05-26         0.54         66           PINE APPLE         0.80         1981-05-26         0.46         47           RUSSELLVILLE No. 2         3.00         1991-05-26         0.87         74           WALLACE 2 E         1.04         1991-05-26         0.85         121           27 May 2015         2.10         1963-05-26         0.85         121           27 May 2015         2.10         1963-05-27         1.49         74           HUNTSVILLE INTL AIRPT         2.15         1973-05-27         1.50         56           28 May 2015         2.03         1896-05-28         1.42         65           GREENSBORO         2.03         1896-05-28         1.68         123           OPELIKA         2.40         1996-05-28         1.65         58           RUSSELLVILLE No. 2         4.00         2008-05-28         1.62         57           29 May 2015         1.65	MONTGOMERY AIRPT	0.90	1980-05-25	0.65	67
LAY DAM       1.62       1982-05-26       1.47       78         MITCHELL DAM       1.89       1963-05-26       1.05       78         MOBILE DNTWN AIRPRT       1.13       1951-05-26       0.54       66         PINE APPLE       0.80       1981-05-26       0.46       47         RUSSELLVILLE No. 2       3.00       1991-05-26       0.87       74         WALLACE 2 E       1.04       1991-05-26       0.85       121         27 May 2015       2.10       1963-05-26       0.85       121         27 May 2015       2.10       1960-05-27       1.49       74         HUNTSVILLE INTL AIRPT       2.15       1973-05-27       1.50       56         28 May 2015       2.03       1896-05-28       1.42       65         GREENSBORO       2.03       1896-05-28       1.68       123         OPELIKA       2.40       1996-05-28       1.65       58         RUSSELLVILLE No. 2       4.00       2008-05-28       3.13       61         WARRIOR L&D       1.65       1971-05-28       1.62       57         29 May 2015       240       1906-05-29       1.50       45         ALEXANDER CITY       2.41	26 May 2015				
MITCHELL DAM       1.89       1963-05-26       1.05       78         MOBILE DNTWN AIRPRT       1.13       1951-05-26       0.54       66         PINE APPLE       0.80       1981-05-26       0.46       47         RUSSELLVILLE No. 2       3.00       1991-05-26       2.90       61         WALLACE 2 E       1.04       1991-05-26       0.87       74         WETUMPKA       2.10       1963-05-26       0.85       121         27 May 2015       ATHENS       1.65       1960-05-27       1.49       74         HUNTSVILLE INTL AIRPT       2.15       1973-05-27       1.50       56         28 May 2015       BELLE MINA       1.70       2008-05-28       1.42       65         GREENSBORO       2.03       1896-05-28       1.68       123         OPELIKA       2.40       1996-05-28       1.05       58         RUSSELLVILLE No. 2       4.00       2008-05-28       3.13       61         WARRIOR L&D       1.65       1971-05-28       3.62       57         29 May 2015	JORDAN DAM	1.03	1971-05-26	0.65	78
MOBILE DNTWN AIRPRT         1.13         1951-05-26         0.54         66           PINE APPLE         0.80         1981-05-26         0.46         47           RUSSELLVILLE No. 2         3.00         1991-05-26         2.90         61           WALLACE 2 E         1.04         1991-05-26         0.87         74           WETUMPKA         2.10         1963-05-26         0.85         121           27 May 2015	LAY DAM	1.62	1982-05-26	1.47	78
PINE APPLE         0.80         1981-05-26         0.46         47           RUSSELLVILLE No. 2         3.00         1991-05-26         2.90         61           WALLACE 2 E         1.04         1991-05-26         0.87         74           WETUMPKA         2.10         1963-05-26         0.85         121           27 May 2015	MITCHELL DAM	1.89	1963-05-26	1.05	78
RUSSELLVILLE No. 2       3.00       1991-05-26       2.90       61         WALLACE 2 E       1.04       1991-05-26       0.87       74         WETUMPKA       2.10       1963-05-26       0.85       121         27 May 2015	MOBILE DNTWN AIRPRT	1.13	1951-05-26	0.54	66
WALLACE 2 E         1.04         1991-05-26         0.87         74           WETUMPKA         2.10         1963-05-26         0.85         121           27 May 2015         210         1963-05-26         0.85         121           ATHENS         1.65         1960-05-27         1.49         74           HUNTSVILLE INTL AIRPT         2.15         1973-05-27         1.50         56           28 May 2015         BELLE MINA         1.70         2008-05-28         1.42         65           GREENSBORO         2.03         1896-05-28         1.68         123           OPELIKA         2.40         1996-05-28         1.05         58           RUSSELLVILLE No. 2         4.00         2008-05-28         1.62         57           29 May 2015         1.65         1971-05-28         1.62         57           29 May 2015         2.41         2001-05-29         1.50         45           JACKSONVILLE         3.36         2000-05-29         1.32         67           MOULTON 2         1.37         1998-05-29         1.16         58	PINE APPLE	0.80	1981-05-26	0.46	47
WETUMPKA         2.10         1963-05-26         0.85         121           27 May 2015	RUSSELLVILLE No. 2	3.00	1991-05-26	2.90	61
27 May 2015         ATHENS       1.65       1960-05-27       1.49       74         HUNTSVILLE INTLAIRPT       2.15       1973-05-27       1.50       56         28 May 2015       5       5       56       56         BELLE MINA       1.70       2008-05-28       1.42       65         GREENSBORO       2.03       1896-05-28       1.68       123         OPELIKA       2.40       1996-05-28       1.05       58         RUSSELLVILLE No. 2       4.00       2008-05-28       3.13       61         WARRIOR L&D       1.65       1971-05-28       1.62       57         29 May 2015       2.41       2001-05-29       1.50       45         JACKSONVILLE       3.36       2000-05-29       1.32       67         MOULTON 2       1.37       1998-05-29       1.16       58	WALLACE 2 E	1.04	1991-05-26	0.87	74
ATHENS         1.65         1960-05-27         1.49         74           HUNTSVILLE INTL AIRPT         2.15         1973-05-27         1.50         56           28 May 2015         56         56         56         56           BELLE MINA         1.70         2008-05-28         1.42         65           GREENSBORO         2.03         1896-05-28         1.68         123           OPELIKA         2.40         1996-05-28         1.05         58           RUSSELLVILLE No. 2         4.00         2008-05-28         3.13         61           WARRIOR L&D         1.65         1971-05-28         1.62         57           29 May 2015         400         2001-05-29         1.50         45           JACKSONVILLE         3.36         2000-05-29         1.32         67           MOULTON 2         1.37         1998-05-29         1.16         58	WETUMPKA	2.10	1963-05-26	0.85	121
HUNTSVILLE INTLAIRPT         2.15         1973-05-27         1.50         56           28 May 2015         BELLE MINA         1.70         2008-05-28         1.42         65           GREENSBORO         2.03         1896-05-28         1.68         123           OPELIKA         2.40         1996-05-28         1.05         58           RUSSELLVILLE No. 2         4.00         2008-05-28         3.13         61           WARRIOR L&D         1.65         1971-05-28         1.62         57           29 May 2015         ALEXANDER CITY         2.41         2001-05-29         1.50         45           JACKSONVILLE         3.36         2000-05-29         1.32         67           MOULTON 2         1.37         1998-05-29         1.16         58	27 May 2015				
28 May 2015         5           BELLE MINA         1.70         2008-05-28         1.42         65           GREENSBORO         2.03         1896-05-28         1.68         123           OPELIKA         2.40         1996-05-28         1.05         58           RUSSELLVILLE No. 2         4.00         2008-05-28         3.13         61           WARRIOR L&D         1.65         1971-05-28         1.62         57           29 May 2015         45           ALEXANDER CITY         2.41         2001-05-29         1.50         45           JACKSONVILLE         3.36         2000-05-29         1.32         67           MOULTON 2         1.37         1998-05-29         1.16         58	ATHENS	1.65	1960-05-27	1.49	74
BELLE MINA         1.70         2008-05-28         1.42         65           GREENSBORO         2.03         1896-05-28         1.68         123           OPELIKA         2.40         1996-05-28         1.05         58           RUSSELLVILLE No. 2         4.00         2008-05-28         3.13         61           WARRIOR L&D         1.65         1971-05-28         1.62         57           29 May 2015         ALEXANDER CITY         2.41         2001-05-29         1.50         45           JACKSONVILLE         3.36         2000-05-29         1.32         67           MOULTON 2         1.37         1998-05-29         1.16         58	HUNTSVILLE INTLAIRPT	2.15	1973-05-27	1.50	56
GREENSBORO         2.03         1896-05-28         1.68         123           OPELIKA         2.40         1996-05-28         1.05         58           RUSSELLVILLE No. 2         4.00         2008-05-28         3.13         61           WARRIOR L&D         1.65         1971-05-28         1.62         57           29 May 2015         41         2001-05-29         1.50         45           JACKSONVILLE         3.36         2000-05-29         1.32         67           MOULTON 2         1.37         1998-05-29         1.16         58	28 May 2015				
OPELIKA         2.40         1996-05-28         1.05         58           RUSSELLVILLE No. 2         4.00         2008-05-28         3.13         61           WARRIOR L&D         1.65         1971-05-28         1.62         57           29 May 2015         4.00         2001-05-29         1.50         45           JACKSONVILLE         3.36         2000-05-29         1.32         67           MOULTON 2         1.37         1998-05-29         1.16         58	BELLE MINA	1.70	2008-05-28	1.42	65
RUSSELLVILLE No. 2         4.00         2008-05-28         3.13         61           WARRIOR L&D         1.65         1971-05-28         1.62         57           29 May 2015         ALEXANDER CITY         2.41         2001-05-29         1.50         45           JACKSONVILLE         3.36         2000-05-29         1.32         67           MOULTON 2         1.37         1998-05-29         1.16         58	GREENSBORO	2.03	1896-05-28	1.68	123
WARRIOR L&D         1.65         1971-05-28         1.62         57           29 May 2015	OPELIKA	2.40	1996-05-28	1.05	58
29 May 2015         2.41         2001-05-29         1.50         45           JACKSONVILLE         3.36         2000-05-29         1.32         67           MOULTON 2         1.37         1998-05-29         1.16         58	RUSSELLVILLE No. 2	4.00	2008-05-28	3.13	61
ALEXANDER CITY 2.41 2001-05-29 1.50 45 JACKSONVILLE 3.36 2000-05-29 1.32 67 MOULTON 2 1.37 1998-05-29 1.16 58	WARRIOR L&D	1.65	1971-05-28	1.62	57
ALEXANDER CITY 2.41 2001-05-29 1.50 45 JACKSONVILLE 3.36 2000-05-29 1.32 67 MOULTON 2 1.37 1998-05-29 1.16 58	29 May 2015				
JACKSONVILLE 3.36 2000-05-29 1.32 67 MOULTON 2 1.37 1998-05-29 1.16 58		2.41	2001-05-29	1.50	45
MOULTON 2 1.37 1998-05-29 1.16 58					

	New Record	Previous Hottest Day	Previous Record	Period of Record
07 May 2015				
GENEVA NUMBER 2	92	2007-05-07	91	39
09 May 2015				
BANKHEAD L&D	92	2004-05-09	90	58
10 May 2015				
CLAYTON	92	2002-05-10	91	59
HEFLIN	88	2011-05-10	87	59
HUNTSVILLE AIRPORT	92	1962-05-10	91	56
MONTGOMERY AIRPT	93	1955-05-10	92	67
11 May 2015				
GAINESVILLE	91	2011-05-11	90	57
RUSSELLVILLE No. 2	91	2011-05-11	90	61
12 May 2015				
GENEVA NO. 2	96	2002-05-12	95	39
15 May 2015				
ENTERPRISE 2 W	94	1998-05-15	93	49
20 May 2015				
GENEVA No. 2	97	1998-05-20	93	39
22 May 2015				
DAUPHIN ISLAND No. 2	89	2004-05-22	87	39

## Minimum Low Temperature, Daily

New Reco		Previous Record	Period of Record
01 May 2015			
CHATOM	2008-05-01	42	65
02 May 2015			
CHATOM	1963-05-02	43	65
MOBILE REG. AIRPORT47	2005-05-02	50	67
WETUMPKA	2005-05-02	42	118
03 May 2015			
WETUMPKA	1909-05-03	40	118
14 May 2015			
DAUPHIN ISLAND No. 2	2002-05-14	59	39
22 May 2015			
WETUMPKA46	1954-05-22	47	118

	Ave. Total Precip.	# Castinua	May
Automon		1.0	Usuata
Autauga	5.40	2	Houston
Baldwin	3.17	20	Jackson
Barbour	n.a.	0	Jefferso
Bibb	4.51	1	Lama
Blount	3.81	9	Lauderdal
Bullock	n.a.	0	Lawrence
Butler	n.a.	0	Le
Calhoun	5.34	2	Limeston
Chambers	n.a.	0	Lownde
Cherokee	4.76	1	Macor
Chilton	0.70	1	Madison
Choctaw	2.60	1	Marenge
Clarke	5.21	1	Mario
Clay	n.a.	0	Marshal
Cleburne	n.a.	0	Mobil
Coffee	5.18	1	Monro
Colbert	6.55	8	Montgomer
Conecuh	n.a.	0	Morga
Coosa	4.66	2	Perry
Covington	n.a.	0	Picken
Crenshaw	n.a.	0	Pik
Cullman	3.15	5	Randolpl
Dale	6.36	1	Russel
Dallas	7.01	1	St. Clai
DeKalb	3.53	3	Shelby
Elmore	5.20	7	Sumte
Escambia	5.95	1	Talladeg
Etowah	4.86	1	Tallapoos
Fayette	4.47	1	Tuscaloos
Franklin	n.a.	0	Walke
Geneva	n.a.	0	Washington
Greene	n.a.	0	Wilco
Hale	n.a.	0	Winston
Henry	n.a.	0	

1 http://lwf.ncdc.noaa.gov/extremes/records/

May 2015

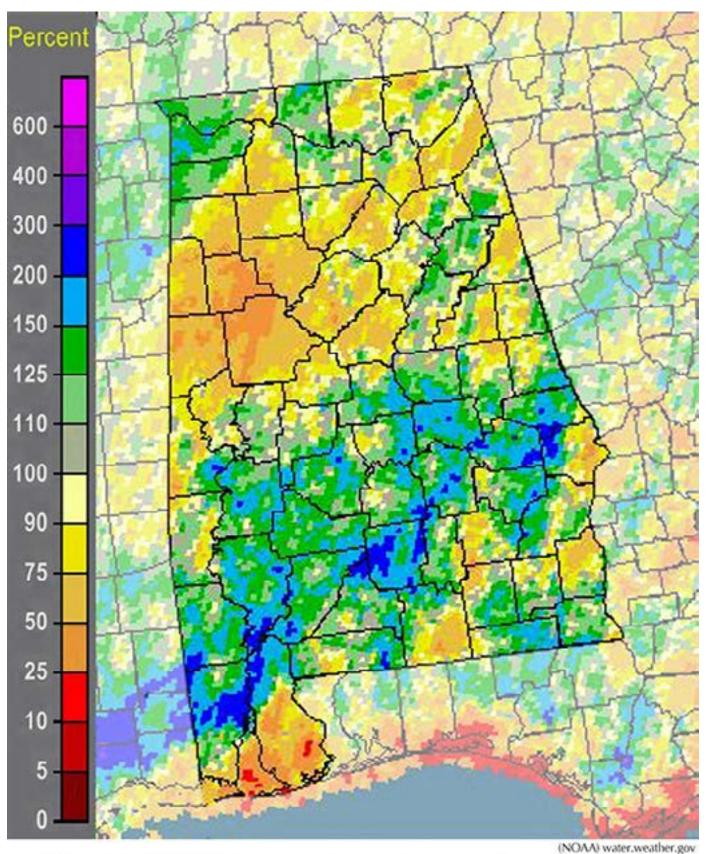
	Ave. Total Precip.	-
ouston	5.87	1
ckson	4.51	7
ferson	2.74	15
Lamar	3.29	1
erdale	5.68	9
тепсе	5.44	2
Lee	3.19	4
estone	5.60	10
wndes	n.a.	0
lacon	n.a.	0
adison	4.15	49
rengo	n.a.	0
farion	3.23	2
ırshall	3.93	11
fobile	7.14	14
onroe	7.49	2
omery	4.45	3
lorgan	6.10	7
Репу	n.a.	0
ickens	3.53	1
Pike	n.a.	0
dolph	5.58	1
ussell	3.01	2
Clair	3.60	4
helby	3.36	18
umter	n.a.	0
adega	4.98	6
poosa	3.80	4
aloosa	2.34	4
Valker	0.25	1
ington	5.37	1
Vilcox	4.51	2
inston	4.78	2

## Normal May

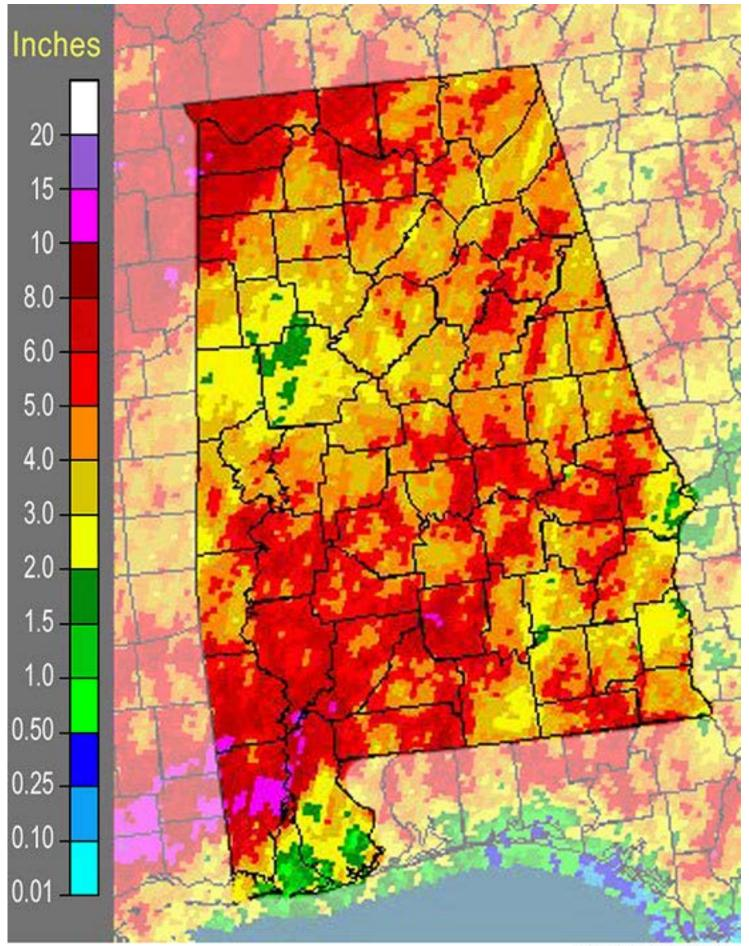
Precipitation	n*
Abbeville	
Alberta	4.25"
Alex City	
Aliceville	
Andalusia	
Ashland	4.44*
Athens	4.12"
Bay Minette	5.48*
Bessemer	5.16"
Billingsley	3.70*
Centreville WSMO	
Chatom	5.19"
Claiborne L&D	4.33*
Clayton	4.00"
Dauphin Isl	5.51*
Elba	
Eufaula WR	4.04"
Evergreen	
Fayette	4.42"
Geneva 2	
Greenville	
Haleyville	4.97*
Hamilton 3S	5.92"
Heflin	
Hurtsboro	200703
Jasper	
Lafayette	
Livingston	4.18"
Melvin	4.52*
Milstead	3.93"
Moulton	
Oneonta	
Perryville	
Plantersville	
Rock Mills	
Rockford	
Sylacauga	
Union Springs	
Uniontown	
Vernon	4.94*
Warrior L&D	
Wetumpka	
"Southeast Regional Climate www.serrc.com	e Center

www.serrc.com

May/June 2015 Alabama Climate Report \* Office of the Alabama Climatologist \* http://nsste.uah.edu/aose/ The University of Alabama in Huntsville



May 2015 NWS percentage of normal precipitation



(NOAA) water.weather.gov

May 2015 NWS multi-sensor precipitation estimate

			Chocta	the second s	, Pea and Y	And in the part of the local data and the	and the part of the second sec	and the state of the state of the	and search a first scheme by	nority					
	-	to state a			d Warning :		a second second second	and the second second							. uno
County	Gauge	Location & Water Body	2015 2014	Feb 2015 2014	March 2015 2014	April 2015 2014	May 2015 2014	2015 2014	2015 2014	Aug 2015 2014	Sept 2015 2014	Oct 2015 2014	Nov 2015 2014	Dec 2015 2014	2015 2014
Barbour	Star Hill	AL Hwy. 239 S	2.76	4.28	2.08	6.28	8.12						Contraction in the		23.5
	Stor Hill		2.64	5.20	4.84	10.60	3.52			3				. 8	26.8
	Texasville	East Fork	2.72	4.24	1.08	8.40	4.76			Î					21.2
	Texasville	Choctawhatchee	3.40	5.00	4.40	14.80	3.08								30.6
Colfee	Big Creek	Big Creek	3.36	4.16	2.08	8.84	3.04								21.4
	Big Creek	Hwy. 87 North	3.24	5.60	4.48	13.68	5.44							0	32.4
	Elba	Pea River	2.92	3.88	2.68	5.80	4.76								20.0
	5100	Hwy. 84 East	2.92	5.20	4.16	13.24	4.84						2	. š	30.3
	Enterprise	137 Lester Dr.	3.08	4.36	1.56	10.20	3.80								23.0
	Enterprise		3.24	5.48	6.60	16.52	3.76		1.1	2	2				35.6
	Folsom Bridge	Pea River	2.68	4.12	2.48	10.16	4,44								23.8
	Folsom Bridge	Hwy. 167 North	3.08	5.48	4.32	15.16	6.76				8		1.1		34.8
	Lowry Mill	Whitewater	3.48	3.92	2.32	5.64	3.80							1	19.1
	LOWTY MIL	Creek	3.16	6.04	4.28	13.84	4.35						1		31.6
	New Brockton	Farm Center	2.72	4.60	2.36	6.64	4.24								20.5
	New Brockton	Hwy. 84	3.00	4.96	5.16	16.20	4.72		1						34.0
ovington	Yellow River	Yellow River	3.20	3.80	2.84	9.05	1.92	-							20.8
and and a second	Yellow River	Hwy. 55	3.16	5.16	7.04	15.88	4.60								35.8
	Yellow River*	Yellow River	n/a	3.93	2.49	7.32	3.48			8	2			1	17.2
	Yellow River	Hwy. 84	n/a	n/0	n/o	1/0	No	1							1/0
Dale	Ariton	Pea River	3.04	4.32	2.52	7.32	3.52			· · · · · ·			1		20.7
	Ariton	US Hwy. 231 North	3.36	5.48	4.12	14.00	2.88								29.8
	Daleville	Claybank Creek	3.60	4.52	1.60	9.68	4,64						1		24.0
	Daleville	Hwy. 84 West	2.60	6.00	6.44	16.08	2.52								33.6
	Newton	Choctawhatchee	2.96	3.80	1.64	7.04	4.68			S	1				20.1
	Newton	River, Hwy. 123 N	2.44	5.32	5.48	14.16	5.76							8	33.1
	Ozark	Little Claybank Cr.	3.04	4.44	1.04	10.60	4.36		-				2 - S	1	23.4
	Orork	US Hwy. 231	2.84	5.48	4.56	15.04	3.92								31.8
	Skipperville	West Fork	2.88	5.16	1.56	7.04	2.32								18.9
	Skipperville	Choctawhatchee	2.80	5.68	4,44	12.28	3.28							1	28.48
ige 2		N		whatchee,	-TO-DATE I Pea and Ye Warning S	low River	s Watersh	ed Manag		hority					
	1	Location &	Jan	Feb	March	April	May	June	July	Aug	Sept	Oct	Nov	Dec	YTD
County	Gauge	Water Body	2015 2014	2015 2014	2015 2014	2015 2014	2015 2014	2015 2014	2015 2014	2015 2014	2015 2014	2015 2014	2015 2014	2015 2014	2015 2014
Geneva	Geneva	Choctawhatchee	2.92	3.08	2.32	8,44	6.68								23.44
	Geneva	River, Hwy. 52 E	3.68	6.28	7.52	14.16	4.88				12		S	1	36.5
	Sellersville	Double Bridges	4.24	3.64	3.64	13.40	5.80							1	30.7
	Ver Sole Providence				0.00										1 33 4
	Sellersville	Creek, Cty. Rd. 40	2.48	5.16	6.52	14.12	5.52	V			12	5		<u> </u>	33.80

Alabama Climate Report **Climate Extremes** Hottest - Coldest Statewide Average Temperature

http://www.sercc.com/climateinfo/monthly\_seasonal.html Record begins in 1895

# Year-to-date

Hottest	1.	1921	65.7°
	2.	1927	65.6°
	3.	1911	65.3°
	4.	1922	65.2°
	5.	1933	65.1°
		1998	65.1°
	7.	1925	65.0°
	8.	1990	64.9°
		2012	64.9°
	10.	1938	64.5°
	11.	2007	64.4°
	12.	1896	64.3°
January			
through		AVG	63.1°
Dec.			
2014	24.	2014	<b>62.2</b> °
	24.		
	-	1963	61.7°
	11.	1963 1966	61.7° 61.7°
	11. 10.	1963 1966 1895	61.7° 61.7° 61.6°
	11.	1963 1966 1895 1960	61.7° 61.7° 61.6° 61.5°
	11. 10.	1963 1966 1895 1960 1901	61.7° 61.7° 61.6° 61.5° 61.4°
	11. 10. 9.	1963 1966 1895 1960 1901 1969	61.7° 61.7° 61.6° 61.5° 61.4° 61.4°
	11. 10.	1963 1966 1895 1960 1901 1969 1979	$61.7^{\circ}$ $61.6^{\circ}$ $61.5^{\circ}$ $61.4^{\circ}$ $61.4^{\circ}$ $61.4^{\circ}$
	11. 10. 9.	1963 1966 1895 1960 1901 1969 1979 1940	$61.7^{\circ}$ $61.6^{\circ}$ $61.5^{\circ}$ $61.4^{\circ}$ $61.4^{\circ}$ $61.4^{\circ}$ $61.2^{\circ}$
	11. 10. 9. 6.	1963 1966 1895 1960 1901 1969 1979 1940 1958	$61.7^{\circ}$ $61.6^{\circ}$ $61.5^{\circ}$ $61.4^{\circ}$ $61.4^{\circ}$ $61.4^{\circ}$ $61.2^{\circ}$ $61.2^{\circ}$
	<ol> <li>11.</li> <li>10.</li> <li>9.</li> <li>6.</li> <li>3.</li> </ol>	1963 1966 1895 1960 1901 1969 1979 1940	$61.7^{\circ}$ $61.6^{\circ}$ $61.5^{\circ}$ $61.4^{\circ}$ $61.4^{\circ}$ $61.4^{\circ}$ $61.2^{\circ}$ $61.2^{\circ}$ $61.2^{\circ}$ $61.2^{\circ}$
2014	11. 10. 9. 6.	1963 1966 1895 1960 1901 1969 1979 1940 1958	$61.7^{\circ}$ $61.6^{\circ}$ $61.5^{\circ}$ $61.4^{\circ}$ $61.4^{\circ}$ $61.2^{\circ}$ $61.2^{\circ}$ $61.2^{\circ}$ $61.2^{\circ}$ $61.2^{\circ}$ $61.0^{\circ}$
2014	<ol> <li>11.</li> <li>10.</li> <li>9.</li> <li>6.</li> <li>3.</li> </ol>	1963 1966 1895 1960 1901 1969 1979 1940 1958 1983	$61.7^{\circ}$ $61.6^{\circ}$ $61.5^{\circ}$ $61.4^{\circ}$ $61.4^{\circ}$ $61.4^{\circ}$ $61.2^{\circ}$ $61.2^{\circ}$ $61.2^{\circ}$ $61.2^{\circ}$

31.08

21.24

27.88

20.40

27.16

23.24

27.12

YTD

21.89

31.65

#### Office of Alabama Climatologist The University of Alabama in Huntsville nsstc.uah.edu/aosc/

"New gauge at Yellow River on Hwy. 84 began reporting month of February, 2015.

Hwy. 27 East

**Little Choctaw** 

Brannon Stand Rd. 400 Pell Ave.

Hwy. 130 West

East Choctow

Dothan

Dothan

Troy

Trey

Shiloh

Shiloh

Average monthly rainfall of all gauges

Houston

Pike

2.80

3.12

3.24

2.68

2.96

2.88

4.08

Jan

3.02

3.06

2015

2014

5.24

2.84

4.84

4.60

5.04

4,32

4.88

Feb

4.09

5.38

4.72

3.32

5.52

2.16

4.76

2.04

4.32

March

2.20

5.18

12.92

6.16

11.36

6.84

9.08

7.56

11.00

April

8.14

13.71

5.40

5.80

2.92

4.12

5.32

6.44

2.84

May

4.44

4.32

June July Aug

Sept

Oct Nov Dec

Choctawhatchee, Pea and Yellow Rivers Watershed Management Authority

# Alabama Climate Report Climate Extremes Wettest - Driest

**Statewide Average Precipitation** 

http://www.sercc.com/climateinfo/monthly\_seasonal.html Record begins in 1895

Ì	<i>l</i> ear	to	Date
	1.	1929	75.08″
Wettest	2.	1975	74.77″
	3.	2009	73.78″
	4.	1983	70.36″
	5.	1961	69.83″
	6.	1979	67.92″
	7.	1948	67.64″
	8.	1973	67.17″
	9.	1912	66.56″
	10.	1964	66.50″
	11.	1919	65.97"
	12.	1900	65.85″
January through	56.	2014	55.95″
Dec. 2014		AVG	55.10″
		1941	46.19″
	12.	1910	46.19″
	11.	1896	46.16″
		1981	45.80″
	9.	1930	45.80″
	8.	1921	45.44″
	7.	1914	45.33″
	6.	1968	45.22″
	5.	1931	43.84″
	4.	2000	42.50"
	3.	1904	40.60″
	2.	2007	37.87"
Driest	1.	1954	35.39"

#### Office of Alabama Climatologist The University of Alabama in Huntsville nsstc.uah.edu/aosc/

## Alabama State Climatologist

John R. Christy Alabama State Climatologist The University of Alabama in Huntsville christy@nsstc.uah.edu 256-961-7763

### Contact:

Phillip Gentry UAHuntsville Communications The University of Alabama in Huntsville gentry@nsstc.uah.edu 256.961.7618

Bob Clymer Assistant State Climatologist The University of Alabama in Huntsville bob.clymer@nsstc.uah.edu 256-961-7771

http://nsstc.uah.edu/alclimatereport