


The Alabama Climate Report

Brought to you by the Office of the Alabama Climatologist

Volume 7, Number 7, April 2017



Dr. John Christy, Alabama State Climatologist

With the exception of some hefty-sized hail associated with a storm system that went through in early April, it would seem the state got through the month largely unscathed.

Preliminary reports are that Alabama was hit by eleven small tornadoes in April, with six people injured.

That's below the number of tornadoes you might expect in a normal April if you look at the past ten years (not counting April 2011, which was not a normal April). In a normal April, we would expect between 14 and 15 tornadoes. Of course, if you throw in the 109 from April 2011, that 10-year average jumps to just over 24 tornadoes for the month.

Just getting through April obviously doesn't mean it's time to let down our guard. While April is the busiest tornado month of the year, we get tornadoes in every month of the year, including May.

This May is the 100th anniversary of a particularly bad outbreak of seven tornadoes that pummeled the state on May 27-28, 1917, killing 50 people and injuring at least 274. There were probably many more, smaller tornadoes that went unnoted or unreported at that time.

The seven that were recorded include three F-2s, three F-3s and an F-4 that roared through Jefferson and Blount counties destroying dozens of homes and other buildings in Sayre, Bradford and Village Springs. The storm killed 27 people, including 17 in Bradford.

This was part of a much larger storm system that killed at least 344 people in Kansas, Arkansas, Illinois, Kentucky, Tennessee and Alabama.

The violent storm system was at least partially fueled by hot air over the southeast. The Albany-Decatur Daily noted that the day before the storms hit, the temperature in Decatur reached 92 degrees, the warmest day yet during the spring of 1917.

In newspapers dominated by news from the war in Europe and race riots in St. Louis, International News Service coverage from Birmingham noted the heavy damage in Jefferson, Blount and Walker counties, the loss of life, and the extensive damage to railroads, telegraph wires and crops.

The Daily also reported on the collapse of a large tent used for a local Chautauqua revival and

tent meeting. The tent was pushed down by the wind during the singing of "We Shall See the King Some Day."

During the third verse, "... the hymn ceased suddenly, and without anthem 'Amen." While several people were hit by falling posts, no one was reported injured by the tent collapse.

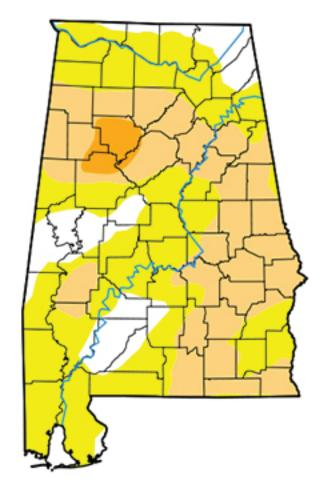
Events from 100 years ago remind us that if you are in Alabama, today is always a good day to be weather aware and weather prepared, no matter which day it might be.

Amen.

- John Christy

U.S. Drought Monitor

Alabama



April 25, 2017 (Released Thursday, Apr. 27, 2017) Valid 8 a.m. EDT

Drought Conditions (Percent Area)

| | None | D0-D4 | D1-D4 | D2-D4 | D3-D4 | D4 |
|---|-------|-------|-------|-------|-------|------|
| Current | 13.28 | 86.72 | 38.65 | 2.67 | 0.00 | 0.00 |
| Last Week 04-18-2017 | 6.84 | 93.16 | 42.71 | 2.67 | 0.00 | 0.00 |
| 3 Months Ago 01-34-3017 | 32.17 | 67.83 | 48.58 | 23.88 | 2.33 | 0.00 |
| Start of Calendar Year 01-03-2017 | 22.97 | 77.03 | 68.12 | 48.58 | 23.32 | 0.00 |
| Start of Water Year 09-27-2016 | 17.15 | 82.85 | 47.12 | 17.94 | 6.36 | 0.00 |
| One Year Ago | 91.12 | 8.88 | 0.00 | 0.00 | 0.00 | 0.00 |

Intensity:



The Drought Monitor focuses on broad-scale conditions. Local conditions may vary. See accompanying text summary for forecast statements.

Author:

Eric Luebehusen U.S. Department of Agriculture



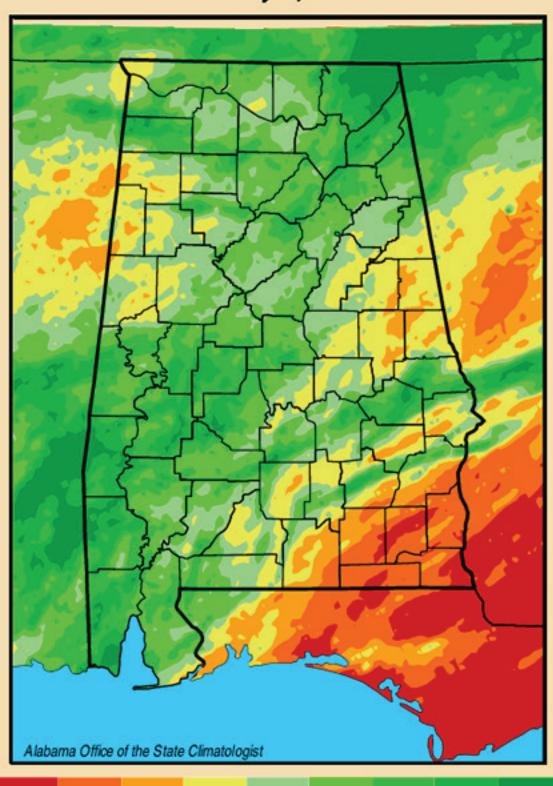






http://droughtmonitor.unl.edu/

Lawn-and-Garden Moisture Index for May 3, 2017



-2.0 -1.5 -1.0 -0.5 0.0 0.5 1.0 1.5 2.0

Alabama Monthly Climate Summaries April 2017

| | | April Mean April Norm | April Hi Temp Record Hi | April Low Temp Record Low | Total Precip. Normal Prec. | Wettest April Driest April | Heaviest Day Record Day |
|----------------------|------|--------------------------|--------------------------------|------------------------------|-------------------------------|-------------------------------|--------------------------------|
| Anniston 2/1 | 1903 | 66.9° 62.0° | 88° 4/29/17 93° 4/17/55 | 36° 4/8/17 26° 4/17/1905 | 5.99° 4.87° | 17.30° 1979 0.17° 1986 | 3.46° 4/5/17 6.15° 4/29/63 |
| Auburn 1/1 | 1893 | 68.3° 64.0° | 87° 4/29/17 94° 4/30/42 | 39° 4/8/17 27° 4/13/40 | 4.11" 4.92" | 17.66* 1984 0.50* 1915 | 1.85° 4/27/17 5.15° 4/8/64 |
| Birmingham 1/1 | 1930 | 69.2° 62.6° | 88° 4/20/17 92° 4/21/87 | 39° 4/8/17 26° 4/11/73 | 6.09" 4.67" | 13.75* 1979 0.42* 1986 | 3.18° 4/3/17 4.61° 4/12/79 |
| Brewton 4/1 | 1977 | 67.4° 65.3° | 86.5° 4/19/17 95° 4/30/43 | 37.5° 4/8/17 25° 4/7/50 | 3.76° 4.50° | 11.13" 1975 0.50" 1981 | 1.42° 4/3/17 9.60° 4/14/55 |
| Calera 9/1 | 1900 | 68.7° 62.4° | 89° 4/29/17 90° 4/24/60 | 39° 4/8/17 25° 4/11/73 | 5.39° 5.15° | 18.32* 1979 0.10* 1925 | 1.93° 4/3/17 5.33° 4/13/79 |
| Clanton 2/1 | 1893 | 66.5° 62.7° | 86.3° 4/28/17 94° 4/25/25 | 35.7° 4/8/17 26° 4/13/40 | 4.31° 5.43° | 22.00° 1979 0.12° 1986 | 1.45° 4/3/17 9.00° 4/8/38 |
| Courtland | | 65.4° M | 85° 4/29/17 M | 35.7° 4/8/17 M | 4.62" M | M M | 1.72" 4/3/17 M |
| Cullman 7/1 | 1907 | 64.6° M | 85.2° 4/29/17 M | 32° 4/8/17 M | 4.90° M | M M | 2.15" 4/3/17 M |
| Decatur 2/1 | 1880 | 65.3° 61.6° | 85° 4/14/17 92° 4/29/1899 | 35° 4/8/17 26° 4/6/1898 | 3.37° 4.50° | 13.57* 1911 0.58* 1930 | 1.64" 4/3/17 4.38" 4/6/1892 |
| Dothan 2/1 | 1902 | 70.4° 67.3° | 90° 4/28/17 95° 4/30/42 | 42° 4/8/17 31° 4/13/40 | 1.58° 4.11° | 10.32* 1944 0.54* 1967 | 0.81° 4/3/17 4.25° 4/6/37 |
| Fairhope 8/1 | 1917 | 67.7° 66.9° | 85.5° 4/27/17 97° 4/10/23 | 39.1° 4/8/17 29° 4/13/40 | 4.97° 4.53° | 13.53* 1980 0.11* 1999 | 2.02° 4/3/17 8.31° 4/15/96 |
| Gadsden 7/1 | 1893 | 64.2° 61.6° | 84.3° 4/29/17 94° 4/30/15 | 33° 4/8/17 24° 4/7/52 | 5.60° 5.21° | 12.65* 1979 0.57* 1986 | 2.22° 4/3/17 4.60° 4/13/79 |
| Gainesville Lock 6/1 | 1948 | 66.7° 63.3° | 87.8° 4/28/17 92°+ 4/28/87 | 39.1° 4/8/17 29° 4/1/87 | 7.23° 5.37° | 18.41° 1979 0.34° 1976 | 2.46° 4/3/17 7.55° 4/13/79 |
| Greensboro 2/1 | 1890 | 66.7° 64.4° | 87° 4/28/17 97° 4/25/16 | 35° 4/8/17 28° 4/13/40 | 6.50° 5.33° | 12.37* 1979 0.59* 1987 | 1.95° 4/30/17 4.46° 4/5/56 |
| Highland Home 3/1 | 1892 | 68.2° 64.8° | 85.4° 4/28/17 96° 4/30/1906 | 45.3° 4/7/17 24° 4/4/87 | 3.38° 4.57° | 14.00" 1964 0.35" 1915 | 1.19° 4/3/17 7.57° 4/27/64 |
| Huntsville 1/1 | 1959 | 68.0° 61.2° | 91° 4/29/17 92° 4/16/67 | 37° 4/8/17 26° 4/1/87 | 3.97° 4.86° | 12.55* 1984 0.42* 1988 | 1.95° 4/3/17 3.85° 4/5/83 |
| | | | | | | | |

Alabama Monthly Climate Summaries April 2016

| | | April Mean April Norm | April Hi Temp Record Hi | April Low Temp Record Lo | Total Precip. Normal Prec. | Wettest April Driest April | Heaviest Day Record Day |
|--------------------------------|------|--------------------------|----------------------------------|---------------------------------------|-------------------------------|-------------------------------|---------------------------------|
| Mobile 3/ | 1900 | 69.6° 67.3° | 88° 4/27/17 94° 4/21/87 | 41° 4/8/17 32° 4/5/87 | 5.76" 5.70" | 15.43° 1980 0.08° 1999 | 2.44" 4/3/17 6.65" 4/5/57 |
| Montgomery 6/ | 1948 | 70.2° 64.8° | 90° 4/28/17 91°+ 4/5/88 | 38° 4/8/17 28° 4/1/87 | 2.76" 4.34" | 15.64" 1964 0.52" 1986 | 1.05" 4/30/17 4.54" 4/8/64 |
| Muscle Shoals 12/ | 1940 | 66.5° 61.5° | 87° 4/14/17 92° 4/30/87 | 36° 4/8/17 27° 4/11/89 | 3.73" 4.43" | 12.81° 1983 0.36° 1986 | 1.28" 4/3/17 5.34" 4/5/83 |
| Russellville 9/ | 1953 | 64.9° 58.0° | 85° 4/14/17 89°+ 4/11/01 | 30.1° 4/8/17 22° 4/11/73 | 6.95" 4.97" | 14.00° 1991 0.57° 1986 | 2.46" 4/22/17 3.85" 4/6/83 |
| Scottsboro 10/ | 1891 | 64.3° 58.7° | 88° 4/29/17 92° 4/30/43 | 33.3° 4/8/17 23°+ 4/3/92 | 4.61" 4.52" | 9.57° 2000 1.22° 1976 | 1.44" 4/3/17 3.72" 4/29/63 |
| Selma 1/ | 1895 | 66.7° 63.5° | 87° 4/28/17 93°+ 4/22/87 | 35.3° 4/8/17 29° 4/13/40 | 4.36" 4.33" | 10.02° 1973 0.22° 1986 | 1.74" 4/30/17 8.74" 4/8/38 |
| Talladega 2/ | 1888 | 66.3° 59.8° | 88.4° 4/29/17 92° 4/18/55 | 34.7° 4/8/17 24°+ 4/3/92 | 4.87" 4.80" | 18.27° 1979 0.35° 1986 | 2.30" 4/5/17 5.72" 4/4/74 |
| Thomasville 9/ | 1891 | 66.9° 64.1° | 86.7° 4/5/17 94° 4/22/87 | 35.4° 4/8/17 27° 4/13/40 | 4.59" 4.64" | 12.02° 1979 0.49° 1987 | 1.41° 4/30/17 5.47° 4/3/79 |
| Troy 6/ | 1908 | 67.6° 63.4° | 87° 4/28/17 94° 4/30/42 | 36° 4/8/17 29° 4/13/40 | 3.43" 4.25" | 8.41° 1979 0.73° 1986 | 1.72" 4/27/17 4.52" 4/15/34 |
| Tuscaloosa 60 | 1948 | 67.7° 63.9° | 89° 4/28/17 94° 4/21/87 | 38° 4/8/17 29° 4/1/87 | 7.57" 5.10" | 14.41" 1979 0.30" 1987 | 2.70° 4/3/17 6.44° 4/12/79 |
| Valley Head 1/ | 1893 | 62.9° 55.9° | 85.9° 4/29/17 88°+ 4/27/86 | 31.1° 4/8/17 19° 4/3/92 | 5.74" 4.73" | 10.08° 1979 1.10° 1976 | 1.78" 4/3/17 4.18" 4/30/63 |
| Statewide April 20 April No | | 67.11° / 62.84° / | 91° Huntsville 97° 2 stations | 30.1° Russellville 19° Valley Head | 4.82" 4.79" | 22.0" Clanton 0.08" Mobile | 3.46" Anniston 9.60" Brewton |

M: Data is missing or not available *New Record #This data is missing this month due to an instrument malfunction

[^] This record differs from long-term data in the AOSC climate database: http://nsstc.uah.edu/alclimate/climate/daily_climate_and_normals.php

Community Collaborative Rain, Hail & Snow Network (CoCoRAHS)

| | - | 20 | 100 | |
|----|---|----|-----|--|
| A. | m | 70 | | |
| | | | | |

| ı | Total Precip. | # Stations | | Total Precip. | # Stations |
|-----------|---------------|------------|------------|---------------|------------|
| Autauga | 3.20 | 2 | Houston | 3.24 | 1 |
| Baldwin | 5.74 | 23 | Jackson | 5.76 | 6 |
| Barbour | n.a. | 0 | Jefferson | 6.65 | 16 |
| Bibb | n.a. | 0 | Lamar | n.a. | 0 |
| Blount | 6.58 | 8 | Lauderdale | 5.24 | 10 |
| Bullock | n.a. | 0 | Lawrence | 5.35 | 2 |
| Butler | 4.83 | 1 | Lee | 4.35 | 4 |
| Calhoun | 5.80 | 2 | Limestone | 5.26 | 9 |
| Chambers | n.a. | 0 | Lowndes | n.a. | 0 |
| Cherokee | n.a. | 0 | Macon | 6.09 | 1 |
| Chilton | 4.87 | 2 | Madison | 3.73 | 39 |
| Choctaw | 7.46 | 1 | Marengo | n.a. | 0 |
| Clarke | 6.04 | 1 | Marion | 5.37 | 1 |
| Clay | n.a. | 0 | Marshall | 5.63 | 10 |
| Cleburne | n.a. | 0 | Mobile | 7.23 | 15 |
| Coffee | 2.12 | 1 | Monroe | 6.72 | 2 |
| Colbert | 5.41 | 5 | Montgomery | 3.73 | 4 |
| Conecuh | 5.31 | 2 | Morgan | 4.54 | 6 |
| Coosa | 3.02 | 2 | Репу | n.a. | 0 |
| Covington | n.a. | 0 | Pickens | 7.27 | 1 |
| Crenshaw | n.a. | 0 | Pike | n.a. | 0 |
| Cullman | 4.97 | 3 | Randolph | 3.81 | 2 |
| Dale | 3.74 | 1 | Russell | 3.75 | 2 |
| Dallas | 5.62 | 1 | St. Clair | 6.46 | 5 |
| DeKalb | 7.24 | 5 | Shelby | 6.43 | 18 |
| Elmore | 3.17 | 6 | Sumter | n.a. | 0 |
| Escambia | 3.71 | 1 | Talladega | 6.28 | 4 |
| Etowah | n.a. | 0 | Tallapoosa | 1.49 | 2 |
| Fayette | 5.12 | 2 | Tuscaloosa | 8.22 | 5 |
| Franklin | n.a. | 0 | Walker | n.a. | 0 |
| Geneva | n.a. | 0 | Washington | 3.82 | 1 |
| Greene | n.a. | 0 | Wilcox | 6.45 | 2 |
| Hale | n.a. | 0 | Winston | 7.27 | 2 |
| Henry | n.a. | 0 | | | |

Normal April Precipitation

| Precipitatio | n* |
|---------------------------|----------|
| Abbeville | 4.08" |
| Alberta | 4.89" |
| Alex City | 4.56" |
| Aliceville | |
| Andalusia | 4.88" |
| Ashland | 4.64" |
| Athens | 4.53" |
| Bay Minette | 5.31" |
| Bessemer | 4.80" |
| Billingsley | 5.00" |
| Centreville WSMO . | 5.02" |
| Chatom | 5.01" |
| Claiborne L&D | 4.29" |
| Clayton | 4.25" |
| Dauphin Isl | |
| Elba | 4.52" |
| Eufaula WR | 3.56" |
| Evergreen | 4.51" |
| Fayette | 5.75" |
| Geneva 2 | 3.92" |
| Greenville | 4.71" |
| Haleyville | 5.48" |
| Hamilton 3S | 5.89" |
| Heflin | 5.26" |
| Hurtsboro | 3.92" |
| Jasper | 5.59" |
| Lafayette | 5.15" |
| Livingston | 5.10" |
| Melvin | 5.38" |
| Milstead | 4.59" |
| Moulton | 5.16" |
| Oneonta | 5.01" |
| Perryville | 5.06" |
| Plantersville | 5.18" |
| Rock Mills | 4.90" |
| Rockford | 5.23" |
| Sylacauga | 4.74" |
| Union Springs | 4.45" |
| Uniontown | 4.64" |
| Vernon | 5.52" |
| Warrior L&D | 5.12" |
| Wetumpka | 4.68" |
| Southeast Regional Climat | e Center |
| www.semc.com | |

"Southeast Regional Climate Center www.serrc.com

New Local Climate Records¹

April 2017

Maximum High Temperature, Daily

Precipitation, Daily

| J | | | , | • |
|----------------------|---------------|----------------------------|--------------------|---------------------|
| | New Record | Previous Hottest Day | Previous Record | Period of Record |
| 02 April 2017 | | | | |
| FT BENNING LAWSON FD | 89 | 2010-04-02 | 86 | 68 |
| 03 April 2017 | | | | |
| FT BENNING LAWSON FD | 89 | 2012-04-03 | 88 | 68 |
| 05 April 2017 | | | | |
| MOBILE DT AIRPORT | 88 | 2016-04-05 | 82 | 68 |
| MOBILE REGLAIRPORT | 86 | 1988-04-05 | 85 | 69 |
| 06 April 2017 | | | | |
| DAUPHIN ISLAND No 2 | 82 | 2008-04-06 | 78 | 41 |
| JACKSON | 87 | 1988-04-06 | 86 | 33 |
| 13 April 2017 | | | | |
| BANKHEAD LOCK & DAM | 96 | 1999-04-13 | 86 | 60 |
| 14 April 2017 | | | | |
| HAMILTON 3 S | 88 | 2010-04-14 | 87 | 55 |
| RUSSELLVILLE No 2 | 86 | 1977-04-14 | 85 | 63 |
| 15 April 2017 | | | | |
| HALEYVILLE | 86 | 1981-04-15 | 85 | 114 |
| 28 April 2017 | | | | |
| CHATOM | 93 | 1996-04-28 | 91 | 67 |
| 29 April 2017 | | | | |
| MONTGOMERY AIRPORT | 90 | 2016-04-29 | 89 | 69 |
| 30 April 2017 | | | | |
| DEMOPOLIS L&D | 89 | 1952-04-30 | 88 | 65 |
| | | | | |

| Max Hi | gh Tem | peratur | e, April |
|--------|--------|---------|----------|
|--------|--------|---------|----------|

| New Recor | | Previous Record | Period o Record |
|------------------------|------------|--------------------|--------------------|
| 13 April 2017 | | | |
| BANKHEAD LOCK & DAM 96 | 1987-04-22 | 94 | 60 |

| | | , Dan | , | | | |
|-----------------------|--------------------|------------|--------|--------|--|--|
| | New Previous Previ | | | | | |
| | Record | Year | Record | Record | | |
| 03 April 2017 | | | | | | |
| ADDISON | 1.90 | 2001-04-03 | 1.45 | 79 | | |
| CAHABA PUMP HOUSE | 1.72 | 1989-04-03 | 0.70 | 35 | | |
| GAINESVILLE LOCK | 3.23 | 1979-04-03 | 2.02 | 69 | | |
| HALEYVILLE | 2.65 | 1977-04-03 | 2.28 | 114 | | |
| HAMILTON 3 S | 2.55 | 1984-04-03 | 1.87 | 55 | | |
| JASPER | 2.27 | 2000-04-03 | 1.60 | 56 | | |
| MOBILE DT AIRPORT | 2.74 | 1950-04-03 | 2.55 | 68 | | |
| MOBILE REGLAIRPORT | 2.44 | 1950-04-03 | 1.78 | 69 | | |
| SULLIGENT | 2.60 | 2000-04-03 | 2.45 | 33 | | |
| TUSCALOOSA MUNI APRT | 2.70 | 2000-04-03 | 1.83 | 69 | | |
| WALNUT GROVE | 1.52 | 1979-04-03 | 1.32 | 76 | | |
| WARRIOR LOCK & DAM | 2.70 | 1979-04-03 | 2.41 | 59 | | |
| 04 April 2017 | | | | | | |
| HOLT LOCK AND DAM | 3.15 | 2001-04-04 | 1.30 | 36 | | |
| TUSCALOOSA OLIVER DAM | M 2.70 | 1957-04-04 | 2.00 | 117 | | |
| 05 April 2017 | | | | | | |
| ANNISTON METRO APORT | 3.46 | 1948-04-05 | 3.01 | 114 | | |
| BESSEMER 3 WSW | 1.84 | 1994-04-05 | 1.55 | 40 | | |
| 06 April 2017 | | | | | | |
| CLAIBORNE LOCK & DAM | 1.70 | 1953-04-06 | 1.35 | 64 | | |
| 18 April 2017 | | | | | | |
| RUSSELLVILLE No 2 | 1.50 | 1978-04-18 | 1.18 | 63 | | |
| 22 April 2017 | | | | | | |
| RUSSELLVILLE No 2 | 2.10 | 1996-04-22 | 1.65 | 63 | | |
| 23 April 2017 | | | | | | |
| ADDISON | 2.57 | 1995-04-23 | 1.93 | 79 | | |
| GADSDEN | 1.60 | 1995-04-23 | 1.20 | 64 | | |
| 27 April 2017 | | | | | | |
| PINE APPLE | 2.15 | 1997-04-27 | 1.30 | 49 | | |
| | | | | | | |

Minimum Low Temperature, Daily

| | New Record | Previous Coldest Day | Previous Record | | |
|----------------------|---------------|----------------------------|--------------------|----|--|
| 09 April 2017 | | - | | | |
| FT BENNING LAWSON FD | 34 | 2016-04-09 | 35 | 68 | |

¹ ncdc.noaa.gov/cdo-web/datatools/records

Alabama State Climatologist John R. Christy

Alabama State Climatologist The University of Alabama in Huntsville christy@nsstc.uah.edu 256-961-7763

Contact:

Phillip Gentry

UAHuntsville Communications
The University of Alabama in Huntsville
gentry@nsstc.uah.edu
256.961.7618

Bob Clymer

Assistant State Climatologist
The University of Alabama in Huntsville
bob.clymer@nsstc.uah.edu
256-961-7771

http://nsstc.uah.edu/alclimatereport