
Alabama Climate Report

Brought to you by the Office of the Alabama Climatologist





Volume 15, Number 13 :: May 2024



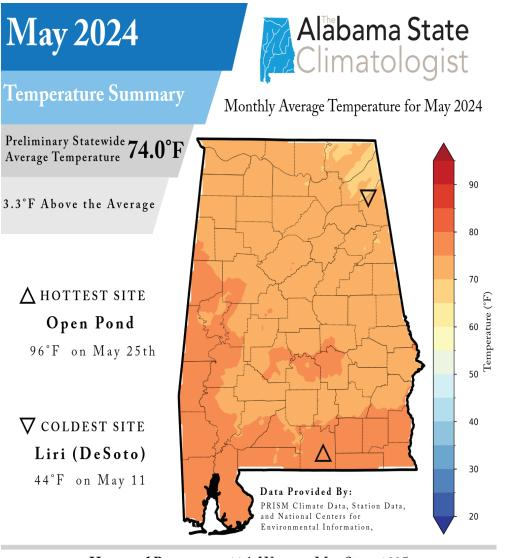
Alabama experienced a notably active weather pattern throughout May. Significant weather events (hail, high winds, and/or tornadoes) were reported on 15 out of the 31 days. Fortunately, despite the 18 reported tornadoes, there were only 7 injuries and no fatalities.

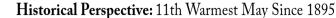
Temperature-wise, the state was warmer than normal at 3.3°F above the long-term average of 70.7°F. Statewide, Alabama recorded its 11th warmest May. One local note: Mobile recorded its 2nd warmest May on record. The warmest reading of the month was recorded at the Open Pond RAWS station in Conecuh National Forest, reaching 96°F on the 25th. Conversely, during a particularly cold snap from the 10th to the 13th, the Liri RAWS station in DeSoto State Park recorded the coldest temperature of the month at 44°F on the 11th.

Following a drier than normal April, May rebounded with 1.9 inches of above normal rainfall. Most of the state experienced wetter than normal conditions, except for areas around Birmingham and to the west. A COOP station in Calera, AL recorded the driest total of the month at 2.33 inches of rainfall with no missing observations. The southern half of Alabama and parts of the northern Alabama were generally wetter than normal, with the Madison 8.0 N CoCoRaHS station recording the most rainfall of the month at 12.24 inches.


As we conclude the climatological spring (March, April, May), let's review how Alabama fared this spring. Statewide, it was the 8th warmest spring on record, with an average temperature of 65.4°F, which is 2.5°F warmer than normal. Both Birmingham and Huntsville recorded their 2nd warmest spring on record, surpassed only by 2012. From a precipitation standpoint, this spring was the 32nd wettest on record, with 17.02 inches of precipitation, which is 1.81 inches wetter than normal. In terms of tornado activity, it was a relatively typical spring with 27 reported tornadoes, which is slightly above the climatological spring average of 24. However, what was atypical was that majority of these tornadoes occurred in May and not April which is the climatological peak for tornadoes.

Monthly summaries are provided by Dr. Rob Junod, Lee Ellenburg and John Christy.





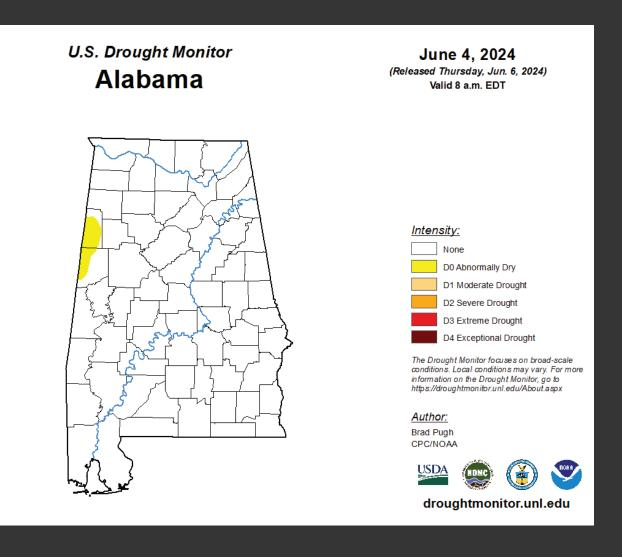




Historical Perspective: 19th Wettest May Since 1895



DROUGHT MONITOR



ALABAMA MONTHLY CLIMATE SUMMARIES

	/		I			
	May Mean	May High Temp	May Low Temp	Total Precip.	Wettest May	Heaviest May
	May Norm	Record High	Record Low 51 5/11/24	Normal Precip.	Driest May	Record May
Anniston	73.2 69.4	89 5/25/24	51 5/11/24 34 5/13/60	5.53"	8.59" 1983	2.34" 5/27/24
	09.4 M	98 5/16/62 M	34 5/13/60 M	4.16" M	1.81" 1977 10.33" 1915	3.32" 5/19/83 M
Aubum	71.7	98 5/27/1911	35 5/13/60	3.75"	.36" 1914	4.53" 5/7/15
	75.5	92 5/26/24	52 5/11/24	3.50"	9.57" 1983	1.41" 5/9/24
Birmingham	70.4	99 5/28/62	36 5/4/71	4.83"	.88" 2000	3.85" 5/6/67
	74.6	91.4 5/28/24	58.6 5/12/24	7.80"	15.97" 1991	2.43" 5/13/24
Brewton	70.9	100 5/26/33	34 5/4/71	5.56"	.85" 1988	5.00+ 5/10/95
Colom	75.2	92 5/26/24	56 5/11/24	1.07"	9.99" 2003	1.56" 5/10/24
Calera	69.5	98 5/21/62	31 5/13/60	4.02"	.34" 1977	3.65" 5/12/12
Clanton	72.9	89.9 5/27/24	54.8 5/11/24	6.33"	13.26" 1991	2.34" 5/9/24
Clanton	70.5	99+ 5/31/45	33 5/13/60	4.36"	.57" 1977	3.75" 5/20/46
Courtland	72.9	89.9 5/27/24	54.8 5/11/24	6.33"	M	2.34" 5/9/24
	M 70.4	M 86.4 5/25/24	M 47.9 5/11/24	M 5.31"	M	M 1.59" 5/9/24
Cullman (St. Bernard)	70.4 M	M	47.9 5/11/24 M	5.31 M	M	1.59 5/9/24 M
	73.7	89 5/26/24	50 5/11/24	5.49"	8.44" 1907	1.29" 5/8/24
Decatur (Pryor Field)	70.2	100 3/31/14	34 5/2/1909	3.87"	.15" 1941	3.50" 5/29/1912
	77.5	93 5/28/24	61 5/11/24	5.78"	8.73" 1947	3.12" 5/9/24
Dothan	74.6	104 5/30/37	44 5/5/54	3.37"	.45" 1962	4.10" 5/12/1903
	76	91.1 5/28/24	60.5 5/16/24	8.43"	13.75" 1991	4.67" 5/13/24
Fairhope	73.3	98 5/27/53	43 5/13/60	5.60"	.31" 1988	6.54" 5/20/81
Gadsden	69.3	84 5/25/24	47.3 5/11/24	5.14"	7.75" 1973	2.29" 5/27/24
Gausden	68.4	99 5/24/70	33 5/13/60	4.59"	1.43" 2000	3.22" 5/22/67
Gainesville Lock	74.1	90.7 5/27/24	56 5/11/24	4.60"	12.17" 1978	1.24" 5/13/24
	70	97 5/31/77	38 5/5/86	4.43"	.12" 2000	5.12" 5/1/78
Greensboro	73.8 71.9	90 5/27/24	53.8 5/11/24	3.74"	10.30" 1991	1.40" 5/13/24
	71.9 M	98+ 5/24/96 M	37+ 5/10/66 M	4.47" M	.81" 1992 8.31" 1973	4.10" 5/18/30 M
Guntersville	69.4	99 5/17/62	36 5/2/63	4.47"	1.07" 1982	4.73" 5/3/97
	73.6	87.4 5/26/24	55.8 5/11/24	8.96"	9.61" 1976	2.37" 5/17/24
Highland Home	70.7	98 5/22/62	40 5/13/81	4.05"	.44" 2000	4.46" 5/4/78
	74.3	90 5/26/24	51 6/11/24	6.86'	11.88" 1983	2.57" 5/26/24
Huntsville	69.2	96 5/20/1960	36 5/3/71	5.04"	.78" 2007	4.64" 5/16/80
N 4 - 1- 11 -	78.4	94 5/28/24	64 5/16/24	10.25"	15.08" 1980	7.12" 5/13/24
Mobile	73.5	100+ 5/27/53	43 5/13/60	6.10"	.36" 1996	7.96" 5/5/81
Montgomery	75.5	91 5/27/24	56 5/11/24	7.41"	12.01" 1978	3.59" 5/17/24
Wontgomery	72.3	98 5/27/53	40 5/4/71	4.14"	.68" 1995	5.23" 5/9/78
Muscle Shoals Airport	74.1	90 5/26/24	53 5/11/24	4.17"	11.86" 1983	1.13" 5/8/24
Muscle Offours Allport	68.8	99 5/29/41	36+ 5/4/71	5.30"	1.18" 1987	3.32" 5/17/80
Russellville	70.4	85.9 5/25/24	47.4 5/11/24	7.19"	18.37" 1991	1.97" 5/27/24
	66.3	95+ 5/27/00	31+ 5/4/76	5.87"	.62" 1987	6.10" 5/8/84
Scottsboro	70	86.8 5/26/24	48.5 5/11/24	8.67"	9.81" 1983	2.19" 5/8/24
	68.1 73.8	97 5/29/41 91.2 5/27/24	32 5/4/71 53.9 5/11/24	5.02" 4.98"	1.27" 1992 9.01" 1991	5.00" 5/3/97 1.17" 5/10/24
Selma	71.8	100 5/27/53	40 5/7/44	3.71"	.10" 1977	3.40" 5/4/57
	72.8	89.3 5/25/24	51.2 5/11/24	4.78"	11.72" 1983	1.91" 5/27/24
Talladega	70	96+ 5/25/96	32 5/4/71	4.71"	1.55" 1995	5.22" 5/19/83
	73.5	90 5/27/24	57.4 5/11/24	7.34"	12.04" 1980	2.56" 5/17/24
Thomasville	72.1	99 5/31/37	36 5/13/60	4.75"	.64" 1988	5.07" 5/1/40
Trou	74.4	90 5/26/24	54 5/12/24	8.89"	9.57" 1976	2.72" 5/17/24
Troy	71.2	99 5/30/37	38 5/4/71	3.73"	.14" 1977	4.65" 5/6/53
Tuscaloosa	75.2	92 5/27/24	54 5/11/24	3.04"	11.13" 1976	1.44" 5/9/24
	71.9	98 5/31/51	36 5/4/76	4.55"	.44" 2000	3.91" 5/1/58
Valley Head	68.9	85.4 5/26/24	45.6 5/11/24	4.13"	8.63" 1978	1.09" 5/27/24
	66.4	94+ 5/29/62	29+ 5/4/76	4.70"	1.08" 1992	4.19" 5/3/97

Highest Minimum Temperature Monthly Record						
MOBILE DOWNTOWN AIRPORT, AL US	5/8/24	79	5/21/22	79	75	0
HAMILTON, AL US	5/9/24	71	5/14/95	71	62	0
HEFLIN, AL US	5/9/24	71	5/11/03	71	68	0
MOBILE DOWNTOWN AIRPORT, AL US	5/9/24	80	5/8/24	79	75	1
MOBILE REGIONAL AIRPORT, AL US	5/9/24	79	5/30/04	79	76	0
GREENSBORO, AL US	5/25/24	78	5/6/03	78	132	0
BIRMINGHAM AIRPORT, AL US	5/25/24	76	5/19/22	75	94	1
Highest Precipitation for One Day Monthly Record						
ALEXANDER CITY, AL US	5/10/24	3.67	5/28/73	3.36	54	0.31
OPELIKA, AL US	5/10/24	3.35	5/15/69	3.28	67	0.07
MOBILE DOWNTOWN AIRPORT, AL US	5/13/24	5.85	5/1/13	4.81	75	1.04
CLAYTON, AL US	5/18/24	3.82	5/4/57	3.55	95	0.27
Highest Maximum Temperature Daily Record						
VERNON, AL US	5/1/24	90	5/1/87	90	67	0
VERNON, AL US	5/2/24	89	5/2/12	89	67	0
BANKHEAD LOCK AND DAM, AL US	5/3/24	87	5/3/09	87	67	0
DOTHAN REGIONAL AIRPORT, AL US	5/5/24	92	5/5/22	91	54	1
CLAYTON, AL US	5/6/24	90	5/6/02	90	68	0
DOTHAN REGIONAL AIRPORT, AL US	5/6/24	92	5/6/77	91	54	1
DOTHAN REGIONAL AIRPORT, AL US	5/8/24	93	5/8/77	93	54	0
VERNON, AL US	5/10/24	93	5/10/86	92	67	1
DEMOPOLIS LOCK AND DAM, AL US	5/28/24	95	5/28/19	95	72	0
GREENSBORO, AL US	5/28/24	96	5/28/98	96	132	0

Highest Minimum Temperature Daily Record						
ATHENS, AL US	5/3/24	67	5/3/21	66	32	1
HALEYVILLE, AL US	5/3/24	66	5/3/07	66	121	0
BIRMINGHAM AIRPORT, AL US	5/3/24	72	5/3/22	70	94	2
ATHENS, AL US	5/4/24	66	5/4/18	66	32	0
GADSDEN, AL US	5/4/24	67	5/4/19	65	71	2
HAMILTON, AL US	5/4/24	63	5/4/12	63	62	0
HEFLIN, AL US	5/4/24	65	5/4/12	63	68	2
SYLACAUGA 4 NE, AL US	5/4/24	65	5/4/19	65	69	0
HUNTSVILLE INTNL AIRPORT, AL US	5/4/24	67	5/4/18	66	65	1
ATHENS, AL US	5/7/24	68	5/7/03	67	32	1
BESSEMER 3 WSW, AL US	5/7/24	71	5/7/84	69	47	2
CLAYTON, AL US	5/7/24	67	5/7/77	66	68	1
ONEONTA, AL US	5/7/24	66	5/7/16	65	129	1
HUNTSVILLE INTNL AIRPORT, AL US	5/7/24	69	5/7/02	68	65	1
MOBILE DOWNTOWN AIRPORT, AL US	5/7/24	78	5/7/03	78	75	0
BIRMINGHAM AIRPORT, AL US	5/7/24	72	5/7/02	70	94	2
MUSCLE SHOALS AIRPORT, AL US	5/7/24	69	5/7/02	69	83	0
BANKHEAD LOCK AND DAM, AL US	5/8/24	69	5/8/09	68	67	1
BELLE MINA 2 N, AL US	5/8/24	71	5/8/02	68	74	3
BESSEMER 3 WSW, AL US	5/8/24	73	5/8/23	66	47	7
CLAYTON, AL US	5/8/24	70	5/8/77	67	68	3
DEMOPOLIS LOCK AND DAM, AL US	5/8/24	70	5/8/03	72	72	0
GAINESVILLE LOCK, AL US	5/8/24	71	5/8/03	69	66	2
GUNTERSVILLE, AL US	5/8/24	71	5/8/02	69	114	2
HALEYVILLE, AL US	5/8/24	70	5/8/02	70	121	0
HAMILTON, AL US	5/8/24	69	5/8/03	65	62	4
HEFLIN, AL US	5/8/24	67	5/8/03	66	68	4
LAFAYETTE 2 W, AL US	5/8/24	68	5/8/03	67	79	1
ONEONTA, AL US	5/8/24	68	5/8/03	68	129	0
SELMA, AL US	5/8/24	72	5/8/03	72	123	0
TALLADEGA, AL US	5/8/24	68	5/8/03	67	127	1
VERNON, AL US	5/8/24	71	5/8/10	68	67	3
HUNTSVILLE INTNL AIRPORT, AL US	5/8/24	71	5/8/09	70	65	2
MOBILE DOWNTOWN AIRPORT, AL US	5/8/24	72	5/8/03	70	75	1
ANNISTON METROPOLITAN AIRPORT, AL US	5/8/24	73	5/8/03	68	121	4
BIRMINGHAM AIRPORT, AL US	5/8/24	72	5/8/02	71	94	3
MOBILE REGIONAL AIRPORT, AL US	5/8/24	74	5/8/02	71	76	2
· · · · · · · · · · · · · · · · · · ·		70	5/8/09	74	83	2
MUSCLE SHOALS AIRPORT, AL US TUSCALOOSA AIRPORT ASOS, AL US	5/8/24 5/8/24	74	5/8/03	72	76	0
ATMORE, AL US	5/9/24	73	5/9/03	73	84	2
BANKHEAD LOCK AND DAM, AL US		74		72	67	
	5/9/24	72	5/9/02	72		0
CLANTON, AL US	5/9/24	72	5/9/03	71	130	1
DEMOPOLIS LOCK AND DAM, AL US	5/9/24		5/9/02		72	4
GAINESVILLE LOCK, AL US	5/9/24	73	5/9/03	69	66	4
HAMILTON, AL US	5/9/24	71	5/9/09	66	62	5
HEFLIN, AL US	5/9/24	71	5/9/03	65	68	6
JACKSON, AL US	5/9/24	73	5/9/03	73	40	0
LAFAYETTE 2 W, AL US	5/9/24	72	5/9/71	69	79	3
OPELIKA, AL US	5/9/24	72	5/9/03	67	67	5
SELMA, AL US	5/9/24	73	5/9/03	73	127	0
SYLACAUGA 4 NE, AL US	5/9/24	71	5/9/03	69	69	2

VERNON, AL US	5/9/24	73	5/9/03	69	67	4
MOBILE DOWNTOWN AIRPORT, AL US	5/9/24	80	5/9/03	78	75	2
MOBILE REGIONAL AIRPORT, AL US	5/9/24	79	5/9/03	75	76	4
BESSEMER 3 WSW, AL US	5/17/24	69	5/17/15	68	47	1
ATHENS, AL US	5/22/24	69	5/22/19	69	32	0
MOULTON 2, AL US	5/22/24	68	5/22/19	68	67	0
ATHENS, AL US	5/23/24	70	5/23/04	70	32	0
BESSEMER 3 WSW, AL US	5/23/24	70	5/23/91	70	47	0
GREENSBORO, AL US	5/23/24	74	5/23/53	74	132	0
HAMILTON, AL US	5/23/24	67	5/23/91	67	62	0
VERNON, AL US	5/23/24	71	5/23/22	69	67	2
HUNTSVILLE INTNL AIRPORT, AL US	5/23/24	72	5/23/65	72	65	0
FAYETTE, AL US	5/24/24	69	5/24/98	69	115	0
GREENSBORO, AL US	5/24/24	73	5/24/98	72	132	1
ATMORE, AL US	5/25/24	72	5/25/00	72	84	0
BESSEMER 3 WSW, AL US	5/25/24	73	5/25/89	72	47	1
CLANTON, AL US	5/25/24	71	5/25/00	71	130	0
FAYETTE, AL US	5/25/24	71	5/25/04	71	115	0
GENEVA NUMBER 2, AL US	5/25/24	71	5/25/91	70	48	1
GREENSBORO, AL US	5/25/24	78	5/25/00	74	132	4
MOBILE DOWNTOWN AIRPORT, AL US	5/25/24	77	5/25/00	77	75	0
BIRMINGHAM AIRPORT, AL US	5/25/24	76	5/25/04	72	94	4
ATHENS, AL US	5/26/24	72	5/26/04	71	32	1
ATMORE, AL US	5/26/24	72	5/26/53	72	84	0
MOBILE DOWNTOWN AIRPORT, AL US	5/26/24	77	5/26/08	77	75	0
BIRMINGHAM AIRPORT, AL US	5/26/24	74	5/26/06	73	94	1
BREWTON 3 ENE, AL US	5/27/24	74	5/27/91	71	47	3
CLANTON, AL US	5/27/24	72	5/27/00	72	130	0
DEMOPOLIS LOCK AND DAM, AL US	5/27/24	74	5/27/89	74	72	0
GREENSBORO, AL US	5/27/24	75	5/27/00	75	132	0
OPELIKA, AL US	5/27/24	71	5/27/00	70	67	1
SYLACAUGA 4 NE, AL US	5/27/24	70	5/27/91	70	69	0

ATHENS, AL US 5/9/24 2.57 5/9/21 2.08 83 0. BESSEMER 3 WSW, AL US 5/9/24 1.86 5/9/06 1.64 47 0. BILLINGSLEY, AL US 5/9/24 2.17 5/9/12 1.97 85 0. MOULTON 2, AL US 5/9/24 0.8 5/9/21 1.54 65 0. ADDISON, AL US 5/10/24 1.6 5/10/06 1.55 86 0. ALEXANDER CITY, AL US 5/10/24 3.67 5/10/09 1.1 54 2. CHILDERSBURG WATER PLANT, AL US 5/10/24 3.67 5/10/06 0.87 42 1. CHILDERSBURG WATER PLANT, AL US 5/10/24 3.35 5/10/06 1.76 67 1. CHARAYETTE 2 W, AL US 5/10/24 1.98 5/10/06 2.5 79 0. ONEONTA, AL US 5/10/24 1.98 5/10/06 2.5 79 0. OPELIKA, AL US 5/10/24 2.09 5/10/09 1.73 130 0. DOTHAN REGIONAL AIRPORT, AL US 5/13/24 5.85 <							
JACKSON, AL US 5/14/24 72 5/14/21 75 40 MONTGOMERY AIRPORT, AL US 5/17/24 72 5/17/11 73 76 CLAYTON, AL US 5/18/24 69 5/18/11 71 76 Highest Precipitation Daily Record Image: Construct State St	· ·						
MONTGOMERY AIRPORT, AL US 5/17/24 72 5/17/11 73 76 CLAYTON, AL US 5/18/24 69 5/18/11 71 68 Highest Precipitation Daily Record	GENEVA NUMBER 2, AL US	5/14/24	67			48	-5
CLAYTON, AL US 5/18/24 69 5/18/11 71 68 Highest Precipitation Daily Record Image: Construct State	JACKSON, AL US	5/14/24	72	5/14/21		40	-3
Highest Precipitation Daily Record Image of the state of	MONTGOMERY AIRPORT, AL US	5/17/24	72		73	76	-1
LAFAYETTE 2 W, AL US 5/6/24 1.58 5/6/99 0.92 79 0. ATHENS, AL US 5/9/24 2.57 5/9/21 2.08 83 0. BESSEMER 3 WSW, AL US 5/9/24 2.57 5/9/21 2.08 83 0. BILLINGSLEY, AL US 5/9/24 2.17 5/9/12 1.97 85 0. MOULTON 2, AL US 5/9/24 0.8 5/9/21 1.54 65 0. HUNTSVILLE INTNL AIRPORT, AL US 5/10/24 1.6 5/10/06 1.55 86 0. ALEXANDER CITY, AL US 5/10/24 3.67 5/10/06 1.76 67 1. CHILDERSBURG WATER PLANT, AL US 5/10/24 3.35 5/10/06 1.76 67 1. CLANTON, AL US 5/10/24 2.13 5/10/04 2 68 0. ONEONTA, AL US 5/10/24 3.35 5/10/04 2 68 0. OPELIKA, AL US 5/10/24 3.12 5/10/19 1.41 67 <td>CLAYTON, AL US</td> <td>5/18/24</td> <td>69</td> <td>5/18/11</td> <td>71</td> <td>68</td> <td>-2</td>	CLAYTON, AL US	5/18/24	69	5/18/11	71	68	-2
LAFAYETTE 2 W, AL US 5/6/24 1.58 5/6/99 0.92 79 0. ATHENS, AL US 5/9/24 2.57 5/9/21 2.08 83 0. BESSEMER 3 WSW, AL US 5/9/24 2.57 5/9/21 2.08 83 0. BILLINGSLEY, AL US 5/9/24 2.17 5/9/12 1.97 85 0. MOULTON 2, AL US 5/9/24 0.8 5/9/21 1.54 65 0. HUNTSVILLE INTNL AIRPORT, AL US 5/10/24 1.6 5/10/06 1.55 86 0. ALEXANDER CITY, AL US 5/10/24 3.67 5/10/09 1.1 54 2. CHILDERSBURG WATER PLANT, AL US 5/10/24 3.35 5/10/06 1.76 67 1. CLANTON, AL US 5/10/24 1.9 5/10/04 2 68 0. LAFAYETTE 2 W, AL US 5/10/24 3.35 5/10/04 2 68 0. ONEONTA, AL US 5/10/24 3.35 5/10/09 1.41 67							
ATHENS, AL US 5/9/24 2.57 5/9/21 2.08 83 0. BESSEMER 3 WSW, AL US 5/9/24 1.86 5/9/06 1.64 47 0. BILLINGSLEY, AL US 5/9/24 2.17 5/9/12 1.97 85 0. MOULTON 2, AL US 5/9/24 0.8 5/9/21 1.54 65 0. ADDISON, AL US 5/10/24 1.6 5/10/06 1.55 86 0. ALEXANDER CITY, AL US 5/10/24 3.67 5/10/09 1.1 54 2. CHILDERSBURG WATER PLANT, AL US 5/10/24 3.67 5/10/06 0.87 42 1. CHILDERSBURG WATER PLANT, AL US 5/10/24 3.35 5/10/06 1.76 67 1. CHARAYETTE 2 W, AL US 5/10/24 1.98 5/10/06 2.5 79 0. ONEONTA, AL US 5/10/24 1.98 5/10/06 2.5 79 0. OPELIKA, AL US 5/10/24 2.09 5/10/09 1.73 130 0. DOTHAN REGIONAL AIRPORT, AL US 5/13/24 5.85 <							
BESSEMER 3 WSW, AL US 5/9/24 1.86 5/9/06 1.64 47 0. BILLINGSLEY, AL US 5/9/24 2.17 5/9/12 1.97 85 0.0 MOULTON 2, AL US 5/9/24 0.8 5/9/01 0.8 67 HUNTSVILLE INTNL AIRPORT, AL US 5/10/24 1.6 5/10/06 1.55 86 0.0 ALEXANDER CITY, AL US 5/10/24 3.67 5/10/06 0.87 42 1. CHIDERSBURG WATER PLANT, AL US 5/10/24 3.35 5/10/06 0.87 42 1. CLANTON, AL US 5/10/24 3.35 5/10/06 1.76 67 1. CLANTON, AL US 5/10/24 3.35 5/10/07 1.48 1.9 0.0 ONEONTA, AL US 5/10/24 2.85 5/10/09 1.42 129 0.0 OPELIKA, AL US 5/10/24 2.99 5/10/90 1.73 130 0.0 ODTHAN REGIONAL AIRPORT, AL US 5/13/24 1.24 5/13/90 1.15 <td< td=""><td>· · · · · · · · · · · · · · · · · · ·</td><td></td><td></td><td></td><td></td><td>79</td><td>0.66</td></td<>	· · · · · · · · · · · · · · · · · · ·					79	0.66
BILLINGSLEY, AL US 5/9/24 2.17 5/9/12 1.97 85 0 MOULTON 2, AL US 5/9/24 0.8 5/9/01 0.8 67 HUNTSVILLE INTINL AIRPORT, AL US 5/9/24 1.6 5/9/01 1.54 65 00 ADDISON, AL US 5/10/24 1.6 5/10/06 1.55 86 0. ALEXANDER CITY, AL US 5/10/24 3.67 5/10/09 1.1 54 2. CAHABA PUMP HOUSE, AL US 5/10/24 3.35 5/10/06 0.87 42 1. CHILDERSBURG WATER PLANT, AL US 5/10/24 1.9 5/10/06 1.76 67 1. CLANTON, AL US 5/10/24 1.9 5/10/04 1.8 5/10/24 2.13 5/10/04 2.68 00 OPELIKA, AL US 5/10/24 1.98 5/10/09 1.42 129 0. OPELIKA, AL US 5/10/24 3.35 5/10/19 1.41 67 1. WETUMPKA, AL US 5/13/24 3.12	ATHENS, AL US				2.08	83	0.49
MOULTON 2, AL US 5/9/24 0.8 5/9/01 0.8 67 HUNTSVILLE INTNL AIRPORT, AL US 5/9/24 1.6 5/9/21 1.54 65 0. ADDISON, AL US 5/10/24 1.6 5/10/06 1.55 866 0. ALEXANDER CITY, AL US 5/10/24 3.67 5/10/06 0.87 42 1. CHABAB PUMP HOUSE, AL US 5/10/24 3.35 5/10/06 0.87 42 1. CLINTON, AL US 5/10/24 3.35 5/10/06 1.76 67 1. CLANTON, AL US 5/10/24 3.35 5/10/04 2 68 0. LAFAYETTE 2 W, AL US 5/10/24 2.85 5/10/06 2.5 79 0. ONEONTA, AL US 5/10/24 1.98 5/10/09 1.42 1.9 0. OPELIKA, AL US 5/10/24 3.35 5/10/19 1.41 67 1. DOTHAN REGIONAL AIRPORT, AL US 5/13/24 2.85 5/13/66 4.52 75 <td< td=""><td>BESSEMER 3 WSW, AL US</td><td></td><td></td><td></td><td></td><td>47</td><td>0.22</td></td<>	BESSEMER 3 WSW, AL US					47	0.22
HUNTSVILLE INTNL AIRPORT, AL US 5/9/24 1.6 5/9/21 1.54 65 0. ADDISON, AL US 5/10/24 1.6 5/10/06 1.55 86 0. ALEXANDER CITY, AL US 5/10/24 3.67 5/10/90 1.1 54 2. CAHABA PUMP HOUSE, AL US 5/10/24 3.15 5/10/06 0.87 42 1. CHIDERSBURG WATER PLANT, AL US 5/10/24 3.35 5/10/06 1.76 67 1. CLANTON, AL US 5/10/24 3.35 5/10/09 1.48 129 0. LEFLIN, AL US 5/10/24 2.85 5/10/06 2.5 79 0. ONEONTA, AL US 5/10/24 1.98 5/10/09 1.42 129 0. OPELIKA, AL US 5/10/24 3.35 5/10/19 1.41 67 1. WETUMPKA, AL US 5/10/24 3.12 5/10/90 1.73 130 0. DOTHAN REGIONAL AIRPORT, AL US 5/13/24 3.25 5/13/90 1.15 54 0. MOBILE DOWNTOWN AIRPORT, AL US 5/13/24 1.	BILLINGSLEY, AL US	5/9/24	2.17	5/9/12	1.97	85	0.2
ADDISON, AL US 5/10/24 1.6 5/10/06 1.55 8.6 0. ALEXANDER CITY, AL US 5/10/24 3.67 5/10/90 1.1 5.4 2. CAHABA PUMP HOUSE, AL US 5/10/24 3.15 5/10/06 0.87 4.2 1.1 CHILDERSBURG WATER PLANT, AL US 5/10/24 3.35 5/10/06 1.76 6.7 1.1 CLANTON, AL US 5/10/24 3.35 5/10/06 1.76 6.7 0. LEFLIN, AL US 5/10/24 1.98 5/10/09 1.42 1.68 0. ONEONTA, AL US 5/10/24 1.98 5/10/09 1.42 1.29 0. OPELIKA, AL US 5/10/24 1.98 5/10/09 1.42 1.29 0. ODTHAN REGIONAL AIRPORT, AL US 5/10/24 3.35 5/10/19 1.41 6.7 1.1 WETUMPKA, AL US 5/10/24 3.12 5/10/95 1.8 5.4 1.1 MOBILE DOWNTOWN AIRPORT, AL US 5/13/24 3.12 5/13/90	•	5/9/24	0.8	5/9/01	0.8	67	0
ALEXANDER CITY, AL US 5/10/24 3.67 5/10/90 1.1 5/4 2.2 CAHABA PUMP HOUSE, AL US 5/10/24 2.1 5/10/06 0.87 42 1.1 CHILDERSBURG WATER PLANT, AL US 5/10/24 3.35 5/10/06 1.76 67 1.1 CLANTON, AL US 5/10/24 1.9 5/10/91 1.48 129 0. HEFLIN, AL US 5/10/24 2.85 5/10/06 2.5 79 0. ONEONTA, AL US 5/10/24 2.85 5/10/09 1.42 129 0. OPELIKA, AL US 5/10/24 3.35 5/10/19 1.41 67 1. WETUMPKA, AL US 5/10/24 3.35 5/10/19 1.41 67 1. MUTAN REGIONAL AIRPORT, AL US 5/10/24 3.35 5/10/19 1.41 67 1. MOBILE DOWNTOWN AIRPORT, AL US 5/13/24 5.85 5/13/66 4.52 75 1. DOTHAN REGIONAL AIRPORT, AL US 5/13/24 1.24 5/13/90 1.15 54 0. MONIGOMERY AIRPORT, AL US 5/13/24 <td>HUNTSVILLE INTNL AIRPORT, AL US</td> <td>5/9/24</td> <td>1.6</td> <td>5/9/21</td> <td>1.54</td> <td>65</td> <td>0.06</td>	HUNTSVILLE INTNL AIRPORT, AL US	5/9/24	1.6	5/9/21	1.54	65	0.06
CAHABA PUMP HOUSE, AL US 5/10/24 2.1 5/10/06 0.87 42 1. CHILDERSBURG WATER PLANT, AL US 5/10/24 3.35 5/10/06 1.76 67 1. CLANTON, AL US 5/10/24 1.9 5/10/91 1.48 129 0. HEFLIN, AL US 5/10/24 2.13 5/10/06 2.5 79 0. ONEONTA, AL US 5/10/24 2.85 5/10/09 1.42 129 0. ONEONTA, AL US 5/10/24 1.98 5/10/90 1.42 129 0. OPELIKA, AL US 5/10/24 3.55 5/10/90 1.41 67 1. WETUMPKA, AL US 5/10/24 2.09 5/10/90 1.73 130 0. DOTHAN REGIONAL AIRPORT, AL US 5/13/24 5.85 5/13/66 4.52 75 1. DOTHAN REGIONAL AIRPORT, AL US 5/13/24 1.24 5/13/90 1.15 54 0. MOBILE REGIONAL AIRPORT, AL US 5/13/24 1.24 5/13/91	ADDISON, AL US		1.6	5/10/06	1.55	86	0.05
CHILDERSBURG WATER PLANT, AL US 5/10/24 3.35 5/10/06 1.76 67 1.1 CLANTON, AL US 5/10/24 1.9 5/10/91 1.48 129 0.0 HEFLIN, AL US 5/10/24 2.13 5/10/04 2 68 0.0 LAFAYETTE 2 W, AL US 5/10/24 2.85 5/10/06 2.5 79 0.0 ONEONTA, AL US 5/10/24 1.98 5/10/90 1.42 129 0.0 OPELIKA, AL US 5/10/24 3.35 5/10/90 1.41 67 1.1 WETUMPKA, AL US 5/10/24 3.12 5/10/90 1.73 130 0.0 DOTHAN REGIONAL AIRPORT, AL US 5/13/24 3.12 5/13/90 1.15 54 0.1 MOBILE DOWNTOWN AIRPORT, AL US 5/13/24 5.85 5/13/90 1.15 54 0.0 NONTGOMERY AIRPORT, AL US 5/13/24 1.24 5/13/90 3.09 76 3.5 CLAYTON, AL US 5/14/24 1.43 5/13/91	ALEXANDER CITY, AL US	5/10/24	3.67	5/10/90	1.1	54	2.57
CLANTON, AL US 5/10/24 1.9 5/10/91 1.48 129 0. HEFLIN, AL US 5/10/24 2.13 5/10/04 2 68 0. LAFAYETTE 2 W, AL US 5/10/24 2.85 5/10/06 2.5 79 0. ONEONTA, AL US 5/10/24 1.98 5/10/09 1.42 129 0. OPELIKA, AL US 5/10/24 3.35 5/10/19 1.41 67 1. WETUMPKA, AL US 5/10/24 3.09 5/10/29 1.8 54 1. MOBILE DOWNTOWN AIRPORT, AL US 5/13/24 5.85 5/13/66 4.52 75 1. DOTHAN REGIONAL AIRPORT, AL US 5/13/24 1.24 5/13/90 1.15 54 0. MOBILE REGIONAL AIRPORT, AL US 5/13/24 1.24 5/13/90 1.15 54 0. MONIGOMERY AIRPORT, AL US 5/13/24 1.43 5/13/90 3.09 76 3. MONTGOMERY AIRPORT, AL US 5/14/24 1.62 5/14/17 <	CAHABA PUMP HOUSE, AL US	5/10/24	2.1	5/10/06	0.87	42	1.23
HEFLIN, AL US5/10/242.135/10/042680.LAFAYETTE 2 W, AL US5/10/242.855/10/062.57.90.ONEONTA, AL US5/10/241.985/10/091.421290.OPELIKA, AL US5/10/243.355/10/191.41671.WETUMPKA, AL US5/10/242.095/10/901.731300.DOTHAN REGIONAL AIRPORT, AL US5/10/243.125/10/951.8541.MOBILE DOWNTOWN AIRPORT, AL US5/13/245.855/13/664.527.51.1DOTHAN REGIONAL AIRPORT, AL US5/13/241.245/13/901.155.40.MOBILE REGIONAL AIRPORT, AL US5/13/241.245/13/903.097.63.MONTGOMERY AIRPORT, AL US5/13/241.435/13/911.267.60.CLAYTON, AL US5/14/241.625/14/170.81950.COFFEEVILLE LOCK AND DAM, AL US5/14/241.45/14/021.07481.1GAINESVILLE LOCK, AL US5/14/242.185/14/021.07481.1HEADLAND, AL US5/14/242.175/14/020.897.41.1JACKSON, AL US5/14/243.165/14/663.1620.MONTGOMERY AIRPORT, AL US5/18/243.825/18/661.28952.GENEVA NUMBER 2, AL US5/18/243.825/18/661.28952. <t< td=""><td>CHILDERSBURG WATER PLANT, AL US</td><td>5/10/24</td><td>3.35</td><td>5/10/06</td><td>1.76</td><td>67</td><td>1.59</td></t<>	CHILDERSBURG WATER PLANT, AL US	5/10/24	3.35	5/10/06	1.76	67	1.59
LAFAYETTE 2 W, AL US 5/10/24 2.85 5/10/06 2.5 79 0.0 ONEONTA, AL US 5/10/24 1.98 5/10/09 1.42 129 0.0 OPELIKA, AL US 5/10/24 3.35 5/10/19 1.41 67 1.1 WETUMPKA, AL US 5/10/24 2.09 5/10/90 1.73 130 0.0 DOTHAN REGIONAL AIRPORT, AL US 5/10/24 3.12 5/10/95 1.8 54 1.1 MOBILE DOWNTOWN AIRPORT, AL US 5/13/24 5.85 5/13/66 4.52 75 1.1 DOTHAN REGIONAL AIRPORT, AL US 5/13/24 1.24 5/13/90 1.15 54 0.0 MOBILE REGIONAL AIRPORT, AL US 5/13/24 6.85 5/13/90 3.09 76 3.3 MONTGOMERY AIRPORT, AL US 5/14/24 1.62 5/14/17 0.81 95 0.0 COFFEEVILLE LOCK AND DAM, AL US 5/14/24 1.42 5/14/17 0.81 95 0.0 GENEVA NUMBER 2, AL US 5/14/24 1.43 5/14/17 0.81 95 0.0 GENEVA NUMBER 2,	CLANTON, AL US	5/10/24	1.9	5/10/91	1.48	129	0.42
ONEONTA, AL US 5/10/24 1.98 5/10/09 1.42 129 0. OPELIKA, AL US 5/10/24 3.35 5/10/19 1.41 67 1. WETUMPKA, AL US 5/10/24 2.09 5/10/90 1.73 130 0. DOTHAN REGIONAL AIRPORT, AL US 5/10/24 3.12 5/10/95 1.8 54 1. MOBILE DOWNTOWN AIRPORT, AL US 5/13/24 5.85 5/13/66 4.52 75 1. DOTHAN REGIONAL AIRPORT, AL US 5/13/24 1.24 5/13/90 1.15 54 0. MOBILE REGIONAL AIRPORT, AL US 5/13/24 6.85 5/13/90 3.09 76 3.3 MONTGOMERY AIRPORT, AL US 5/13/24 1.43 5/13/91 1.26 76 0. CLAYTON, AL US 5/14/24 1.62 5/14/17 0.81 95 0. GENEVA NUMBER 2, AL US 5/14/24 1.43 5/14/02 1.07 48 1. HEADLAND, AL US 5/14/24 2.48 5/14/02	HEFLIN, AL US	5/10/24	2.13	5/10/04	2	68	0.13
OPELIKA, AL US 5/10/24 3.35 5/10/19 1.41 67 1. WETUMPKA, AL US 5/10/24 2.09 5/10/90 1.73 130 0. DOTHAN REGIONAL AIRPORT, AL US 5/10/24 3.12 5/10/95 1.8 54 1. MOBILE DOWNTOWN AIRPORT, AL US 5/13/24 5.85 5/13/66 4.52 75 1. DOTHAN REGIONAL AIRPORT, AL US 5/13/24 1.24 5/13/90 1.15 54 0. MOBILE REGIONAL AIRPORT, AL US 5/13/24 6.85 5/13/90 3.09 76 3. MONTGOMERY AIRPORT, AL US 5/13/24 1.43 5/13/91 1.26 76 0. CLAYTON, AL US 5/14/24 1.62 5/14/17 0.81 95 0. COFFEEVILLE LOCK AND DAM, AL US 5/14/24 1.42 5/14/10 0.41 11. GAINESVILLE LOCK, AL US 5/14/24 2.38 5/14/10 0.41 41 1. GENEVA NUMBER 2, AL US 5/14/24 2.48 5/1	LAFAYETTE 2 W, AL US	5/10/24	2.85	5/10/06	2.5	79	0.35
WETUMPKA, AL US 5/10/24 2.09 5/10/90 1.73 130 0. DOTHAN REGIONAL AIRPORT, AL US 5/10/24 3.12 5/10/95 1.8 54 1. MOBILE DOWNTOWN AIRPORT, AL US 5/13/24 5.85 5/13/66 4.52 75 1. DOTHAN REGIONAL AIRPORT, AL US 5/13/24 1.24 5/13/90 1.15 54 0. MOBILE REGIONAL AIRPORT, AL US 5/13/24 6.85 5/13/90 3.09 76 3. MONTGOMERY AIRPORT, AL US 5/13/24 1.43 5/13/90 3.09 76 0. CLAYTON, AL US 5/14/24 1.62 5/14/17 0.81 95 0. COFFEEVILLE LOCK AND DAM, AL US 5/14/24 1.42 5/14/02 0.95 76 0. GENEVA NUMBER 2, AL US 5/14/24 2.18 5/14/02 1.07 48 1. HEADLAND, AL US 5/14/24 2.17 5/14/02 0.89 74 1. JACKSON, AL US 5/14/24 3.16	ONEONTA, AL US	5/10/24	1.98	5/10/09	1.42	129	0.56
DOTHAN REGIONAL AIRPORT, AL US 5/10/24 3.12 5/10/95 1.8 5/4 1. MOBILE DOWNTOWN AIRPORT, AL US 5/13/24 5.85 5/13/66 4.52 75 1. DOTHAN REGIONAL AIRPORT, AL US 5/13/24 1.24 5/13/90 1.15 54 0. MOBILE REGIONAL AIRPORT, AL US 5/13/24 6.85 5/13/90 3.09 76 3. MONTGOMERY AIRPORT, AL US 5/13/24 1.43 5/13/91 1.26 76 0. CLAYTON, AL US 5/14/24 1.62 5/14/17 0.81 95 0. COFFEEVILLE LOCK AND DAM, AL US 5/14/24 2.38 5/14/11 0.41 41 1. GAINESVILLE LOCK, AL US 5/14/24 2.48 5/14/02 0.89 74 1. HEADLAND, AL US 5/14/24 2.17 5/14/02 0.89 74 1. GAINESVILLE LOCK, AL US 5/14/24 2.17 5/14/02 0.89 74 1. JACKSON, AL US 5/14/24 3.16<	OPELIKA, AL US	5/10/24	3.35	5/10/19	1.41	67	1.94
MOBILE DOWNTOWN AIRPORT, AL US 5/13/24 5.85 5/13/66 4.52 75 1. DOTHAN REGIONAL AIRPORT, AL US 5/13/24 1.24 5/13/90 1.15 54 0. MOBILE REGIONAL AIRPORT, AL US 5/13/24 6.85 5/13/90 3.09 76 3. MONTGOMERY AIRPORT, AL US 5/13/24 1.43 5/13/91 1.26 76 0. CLAYTON, AL US 5/14/24 1.62 5/14/17 0.81 95 0. COFFEEVILLE LOCK AND DAM, AL US 5/14/24 2.38 5/14/11 0.41 41 1. GAINESVILLE LOCK, AL US 5/14/24 2.48 5/14/02 1.07 48 1. HEADLAND, AL US 5/14/24 2.17 5/14/02 0.89 74 1. GAINESVILLE LOCK, AL US 5/14/24 2.17 5/14/02 0.89 74 1. HEADLAND, AL US 5/14/24 3.16 5/14/02 0.89 74 1. JACKSON, AL US 5/14/24 3.16 5/14/26 3.1 62 0. MONTGOMERY AIRPORT, AL US <t< td=""><td>WETUMPKA, AL US</td><td>5/10/24</td><td>2.09</td><td>5/10/90</td><td>1.73</td><td>130</td><td>0.36</td></t<>	WETUMPKA, AL US	5/10/24	2.09	5/10/90	1.73	130	0.36
DOTHAN REGIONAL AIRPORT, AL US 5/13/24 1.24 5/13/90 1.15 54 0. MOBILE REGIONAL AIRPORT, AL US 5/13/24 6.85 5/13/90 3.09 76 3. MONTGOMERY AIRPORT, AL US 5/13/24 1.43 5/13/91 1.26 76 0. CLAYTON, AL US 5/14/24 1.62 5/14/17 0.81 95 0. COFFEEVILLE LOCK AND DAM, AL US 5/14/24 2.38 5/14/11 0.41 41 1. GAINESVILLE LOCK, AL US 5/14/24 2.48 5/14/02 0.95 76 0. GENEVA NUMBER 2, AL US 5/14/24 2.8 5/14/02 1.07 48 1. HEADLAND, AL US 5/14/24 2.17 5/14/02 0.89 74 1. JACKSON, AL US 5/14/24 3.16 5/14/02 0.89 74 1. JACKSON, AL US 5/17/24 2.24 5/17/52 1 76 1. CLAYTON, AL US 5/18/24 3.82 5/18/66 1.28 95 2. GENEVA NUMBER 2, AL US 5/18/24 <td< td=""><td>DOTHAN REGIONAL AIRPORT, AL US</td><td>5/10/24</td><td>3.12</td><td>5/10/95</td><td>1.8</td><td>54</td><td>1.32</td></td<>	DOTHAN REGIONAL AIRPORT, AL US	5/10/24	3.12	5/10/95	1.8	54	1.32
MOBILE REGIONAL AIRPORT, AL US 5/13/24 6.85 5/13/90 3.09 76 3. MONTGOMERY AIRPORT, AL US 5/13/24 1.43 5/13/91 1.26 76 0. CLAYTON, AL US 5/14/24 1.62 5/14/17 0.81 95 0. COFFEEVILLE LOCK AND DAM, AL US 5/14/24 2.38 5/14/11 0.41 41 1. GAINESVILLE LOCK, AL US 5/14/24 1.4 5/14/76 0.95 76 0. GENEVA NUMBER 2, AL US 5/14/24 1.4 5/14/02 1.07 48 1. HEADLAND, AL US 5/14/24 2.17 5/14/02 0.89 74 1. JACKSON, AL US 5/14/24 3.16 5/14/02 0.89 74 1. JACKSON, AL US 5/17/24 2.24 5/17/52 1 76 1. CLAYTON, AL US 5/18/24 3.82 5/18/66 1.28 95 2. GENEVA NUMBER 2, AL US 5/18/24 3.3 5/18/18 2 48 1. GENEVA NUMBER 2, AL US 5/18/24 4	MOBILE DOWNTOWN AIRPORT, AL US	5/13/24	5.85	5/13/66	4.52	75	1.33
MONTGOMERY AIRPORT, AL US 5/13/24 1.43 5/13/91 1.26 76 0. CLAYTON, AL US 5/14/24 1.62 5/14/17 0.81 95 0. COFFEEVILLE LOCK AND DAM, AL US 5/14/24 2.38 5/14/11 0.41 41 1. GAINESVILLE LOCK, AL US 5/14/24 1.4 5/14/76 0.95 76 0. GENEVA NUMBER 2, AL US 5/14/24 1.4 5/14/76 0.95 76 0. GENEVA NUMBER 2, AL US 5/14/24 2.8 5/14/02 1.07 48 1. HEADLAND, AL US 5/14/24 2.17 5/14/02 0.89 74 1. JACKSON, AL US 5/14/24 3.16 5/14/02 0.89 74 1. JACKSON, AL US 5/14/24 3.16 5/14/66 3.1 62 0. MONTGOMERY AIRPORT, AL US 5/17/24 2.24 5/17/52 1 76 1. CLAYTON, AL US 5/18/24 3.82 5/18/66 1.28 95 2. GENEVA NUMBER 2, AL US 5/18/24 3.3	DOTHAN REGIONAL AIRPORT, AL US	5/13/24	1.24	5/13/90	1.15	54	0.09
CLAYTON, AL US5/14/241.625/14/170.81950.COFFEEVILLE LOCK AND DAM, AL US5/14/242.385/14/110.41411.GAINESVILLE LOCK, AL US5/14/241.45/14/760.95760.GENEVA NUMBER 2, AL US5/14/242.85/14/021.07481.HEADLAND, AL US5/14/242.175/14/020.89741.JACKSON, AL US5/14/243.165/14/663.1620.MONTGOMERY AIRPORT, AL US5/17/242.245/17/521761.CLAYTON, AL US5/18/243.825/18/661.28952.GENEVA NUMBER 2, AL US5/18/243.35/18/182481.TROY, AL US5/18/2445/18/461.51162	MOBILE REGIONAL AIRPORT, AL US	5/13/24	6.85	5/13/90	3.09	76	3.76
COFFEEVILLE LOCK AND DAM, AL US 5/14/24 2.38 5/14/11 0.41 41 1. GAINESVILLE LOCK, AL US 5/14/24 1.4 5/14/76 0.95 76 0. GENEVA NUMBER 2, AL US 5/14/24 2.8 5/14/02 1.07 48 1. HEADLAND, AL US 5/14/24 2.17 5/14/02 0.89 74 1. JACKSON, AL US 5/14/24 3.16 5/14/66 3.1 62 0. MONTGOMERY AIRPORT, AL US 5/17/24 2.24 5/17/52 1 76 1. CLAYTON, AL US 5/18/24 3.82 5/18/66 1.28 95 2. GENEVA NUMBER 2, AL US 5/18/24 3.3 5/18/18 2 48 1. TROY, AL US 5/18/24 4 5/18/46 1.5 116 2	MONTGOMERY AIRPORT, AL US	5/13/24	1.43	5/13/91	1.26	76	0.17
GAINESVILLE LOCK, AL US5/14/241.45/14/760.95760.GENEVA NUMBER 2, AL US5/14/242.85/14/021.07481.HEADLAND, AL US5/14/242.175/14/020.89741.JACKSON, AL US5/14/243.165/14/663.1620.MONTGOMERY AIRPORT, AL US5/17/242.245/17/521761.CLAYTON, AL US5/18/243.825/18/661.28952.GENEVA NUMBER 2, AL US5/18/243.35/18/182481.5TROY, AL US5/18/2445/18/461.51162.5	CLAYTON, AL US	5/14/24	1.62	5/14/17	0.81	95	0.81
GAINESVILLE LOCK, AL US5/14/241.45/14/760.95760.GENEVA NUMBER 2, AL US5/14/242.85/14/021.07481.HEADLAND, AL US5/14/242.175/14/020.89741.JACKSON, AL US5/14/243.165/14/663.1620.MONTGOMERY AIRPORT, AL US5/17/242.245/17/521761.CLAYTON, AL US5/18/243.825/18/661.28952.GENEVA NUMBER 2, AL US5/18/243.35/18/182481.5TROY, AL US5/18/2445/18/461.51162.5	COFFEEVILLE LOCK AND DAM, AL US	5/14/24	2.38	5/14/11	0.41	41	1.97
HEADLAND, AL US5/14/242.175/14/020.89741.JACKSON, AL US5/14/243.165/14/663.1620.MONTGOMERY AIRPORT, AL US5/17/242.245/17/521761.CLAYTON, AL US5/18/243.825/18/661.28952.GENEVA NUMBER 2, AL US5/18/243.35/18/182481.5TROY, AL US5/18/2445/18/461.51162.	GAINESVILLE LOCK, AL US				0.95	76	0.45
HEADLAND, AL US5/14/242.175/14/020.89741.JACKSON, AL US5/14/243.165/14/663.1620.MONTGOMERY AIRPORT, AL US5/17/242.245/17/521761.CLAYTON, AL US5/18/243.825/18/661.28952.GENEVA NUMBER 2, AL US5/18/243.35/18/182481.5TROY, AL US5/18/2445/18/461.51162.	GENEVA NUMBER 2, AL US	5/14/24	2.8	5/14/02	1.07	48	1.73
JACKSON, AL US5/14/243.165/14/663.1620.MONTGOMERY AIRPORT, AL US5/17/242.245/17/521761.CLAYTON, AL US5/18/243.825/18/661.28952.GENEVA NUMBER 2, AL US5/18/243.35/18/182481TROY, AL US5/18/2445/18/461.51162	HEADLAND, AL US	5/14/24	2.17	5/14/02	0.89	74	1.28
MONTGOMERY AIRPORT, AL US 5/17/24 2.24 5/17/52 1 76 1. CLAYTON, AL US 5/18/24 3.82 5/18/66 1.28 95 2. GENEVA NUMBER 2, AL US 5/18/24 3.3 5/18/18 2 48 1 TROY, AL US 5/18/24 4 5/18/46 1.5 116 2	JACKSON, AL US		3.16	5/14/66	3.1	62	0.06
CLAYTON, AL US 5/18/24 3.82 5/18/66 1.28 95 2. GENEVA NUMBER 2, AL US 5/18/24 3.3 5/18/18 2 48 1 TROY, AL US 5/18/24 4 5/18/46 1.5 116 2	•				1	76	1.24
GENEVA NUMBER 2, AL US 5/18/24 3.3 5/18/18 2 48 11 TROY, AL US 5/18/24 4 5/18/46 1.5 116 2					1.28	95	2.54
TROY, AL US 5/18/24 5/18/46 1.5 116 2	•					48	1.3
	· · · · · · · · · · · · · · · · · · ·					116	2.5
IGENEVA NUIVIBER Z. AL US 5/19/24 2.75 5/19/86 1.76 48 0.	GENEVA NUMBER 2, AL US	5/19/24	2.75	5/19/86	1.76	48	0.99
							0.12
							0.25
							0.23
	•						0.19
							0.15
							0.28
							0.42

CoCoRAHS

		Community Colla	aborative Rain, Hail and Sno	ow Network (CoCoBAHS)			
		contrainty conta	January 2024				
	Ave. Total Precip.	#Stations	Juliudi y 2024	Ave. Total Precip.	#Stations		
	Ave. Total Precip.	# Stations		Ave. rotar riecip.	# Stations	Normalian	
	7.00	2	11	7 70	2	Normal Janu	
Autauga	7.82	2	Houston	7.79	2	· · · ·	
Baldwin	4.78	36	Jackson	6.63			5.30
Barbour	5.06	2	Jefferson	7.16	16		4.84
Bibb	n.a.	0	Lamar	7.81	1		5.69
Blount	6.82	6	Lauderdale	7.10	9		5.30
Bullock	n.a.	0	Lawrence	4.86	4		5.17
Butler	8.64	1	Lee	6.64	5		5.48
Calhoun	8.79	2	Limestone	6.92	8		6.06
Chambers	n.a.	0	Lowndes	n.a.	0	,	5.43
Cherokee	n.a.	0	Macon	n.a.	0		5.34
Chilton	9.91	1	Madison	6.57	26		4.98
Choctaw	7.81	1	Marengo	n.a.	0		MO 5.63
Clarke	8.96	3	Marion	8.31	1	Chatom	5.45
Clay	9.73	1	Marshall	6.04	11	Claiborne L&D	5.49
Cleburne	n.a.	0	Mobile	7.09	25	Clayton	4.91
Coffee	n.a.	0	Monroe	8.26	4	Dauphin Isl.	5.86
Colbert	8.59	5	Montgomery	8.21	4	Elba	5.08
Conecuh	n.a.	0	Morgan	6.45	9	Eufaula WR	5.20
Coosa	n.a.	0	Perry	n.a	0	Evergreen	5.55
Covington	6.49	1	Pickens	n.a	0	Fayette	5.75
Crenshaw	n.a.	0	Pike	n.a	0	Geneva 2	6.43
Cullman	7.01	3	Randolph	5.89	2	Greenville	4.98
Dale	n.a.	0	Russell	7.65	1	Haleyville	5.79
Dallas	10.12	1	St. Clair	7.41	6	Hamilton 3S	5.31
DeKalb	7.29	7	Shelby	7.59	18	Heflin	5.31
Elmore	10.85	4	Sumter	n.a.	0	Hurtsboro	4.89
Escambia	10.85	4	Talladega	9.69	2	Jasper	5.71
Etowah	9.05	2	Tallapoosa	7.31	2	Lafayette	5.19
Fayette	8.94	1	Tuscaloosa	6.97	6		4.77
Franklin	n.a.	0	Walker	8.96	2		5.25
Geneva	8.94	1	Washington	13.54	1		4.85
Greene	n.a.	0	Wilcox	11.37	2		5.03
Hale	n.a.	0	Winston	6.68	3		5.39
Henry	n.a.	0		0.00		Perryville	5.00
	11.0.	Ū				Plantersville	5.26
						Rock Mills	5.39
						Rockford	5.54
						Sylacauga	5.14
						Union Springs	4.77
						Union springs	4.77
						Vernon	5.95
						Warrior L&D	5.34
						Wetumpka	4.87

Alabama State Climatologist

John R. Christy Alabama State Climatologist The University of Alabama in Huntsville christy@nsstc.uah.edu 256-961-7763

Assistant State Climatologist

Robert Junod The University of Alabama in Huntsville rjunod@nsstc.uah.edu 256-961-7743

Associate State Climatologist

Lee Ellenburg The University of Alabama in Huntsville wleoooo1@uah.edu 256-961-7498

For questions, please contact:

alabama.climate@nsstc.uah.edu http://nsstc.uah.edu/alclimatereport