

Volume 14, Number 3 :: JUNE 2022



June signifies the official start of climatological summer (June, July, & August). Generally for an Alabama summer, we can expect hotter temperatures and rain that is more sporadic. This June certainly followed this pattern as the state experienced many days above 90°F and rainfall that varied statewide.

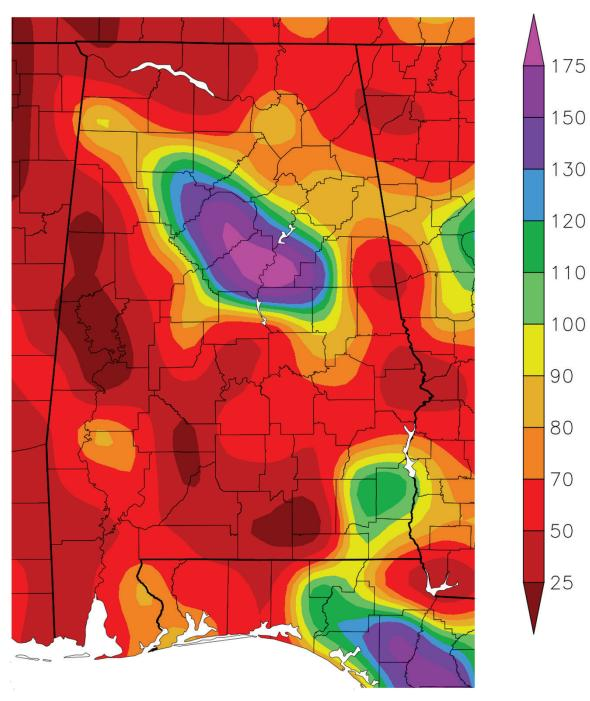
Alabama saw widespread warmth across the state this June. In fact, every single county was 1.3°F or warmer than their respective county long-term average. Statewide, Alabama recorded its 14th warmest June on record. The four major metropolitan areas were also very warm as Mobile, Huntsville, Montgomery, and Birmingham recorded their warmest, 2nd warmest, 3rd warmest, and 5th warmest June on record, respectively. The hottest temperature recorded this month occurred at the Andalusia Opp-airport which topped out at a toasty 105°F on 23rd, which was also a record high temperature for June at that station, though their record begins only in 2006. Nearby stations with records back to the early 1900s have reached as high as 109°F in June. On the other end of the spectrum, a US-Forest station in DeSoto State Park bottomed out at a brisk 50°F during a cold spell that occurred on the 20th.

As with most summer months in Alabama, there were wet locations and dry locations as the plot below shows how much rain fell in Alabama as a percentage of normal in June. Most of the state was drier than normal with the exception of a few central and southeast counties. Many stations recorded very little rainfall, with 17 stations recording less than one inch of rainfall for the entire month of June. A station in Belle Mina recorded the least amount of rainfall for the month at a paltry 0.41 inches. In contrast, a station southeast of Lake Purdy, which is located in the magenta colors in the plot below, recorded 12.29 inches of rainfall which was the wettest location of the month. However, statewide, the total rainfall averaged 3.36 inches, which is slightly less than the long-term average of 4.28 inches.

With the widespread heat and lack of precipitation across much of the state, the heat stress on vegetation is increasing and thus so are drought conditions. Currently, most of the drought is confined to the northern and western Alabama counties but this could change week to week depending on the weather. Be sure to visit https://www.drought.gov/states/alabama for the latest conditions.

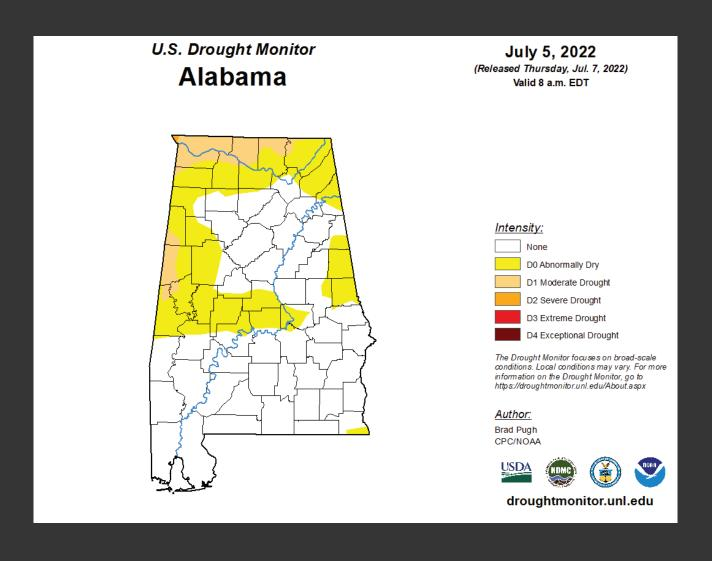
Monthly summaries are provided by Drs. Rob Junod and John Christy.

Percent of Normal Precipitation (%)6/1/2022 - 6/30/2022

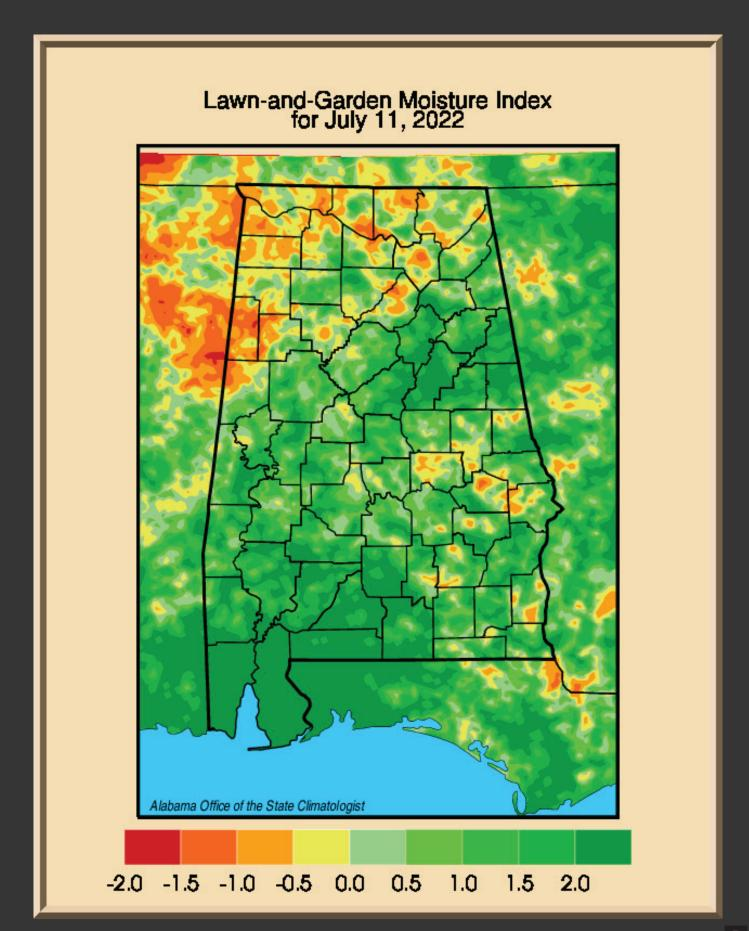


Source: High Plains Regional Climate Center

DROUGHT MONITOR



LAWN AND GARDEN



ALABAMA MONTHLY CLIMATE SUMMARIES

Alabama Monthly Climate Summaries June 2022									
	June 2022								
	June Mean June Norm	June High Temp Record High	June Low Temp Record Low	Total Precip. Normal Precip.	Wettest June Driest June	Heaviest June Record June			
Anniston	79	97 6/15/22	60 6/10/22	3.32"	9.27" 1982	1.46" 6/17/22			
Allilistoli	76.6	102+ 6/27/54	42 6/1/72	4.14"	.00" 1988	3.60" 6/4/50			
Auburn	79.6	96 6/24/22	66 6/10/22	1.27"	8.64" 1909	.60" 6/8/22			
	78.3	107 6/19/33	39 6/3/56	4.17"	.57" 1931	3.64" 6/5/28			
Birmingham	81.2	98 6/23/22	60 6/4/22	9.38"	9.04" 1999 .79" 1988	6.97" 6/8/22 3.85" 6/23/57			
	76.4 78.9	106 6/29/31 97.1 6/23/22	42 6/1/66 65.6 6/1/22	3.78" 2.48"	13.80" 1989	.69" 6/10/22			
Brewton	77.3	109 6/18/33	40 6/3/56	5.97"	1.90" 1998	6.45" 6/3/70			
Colore	80.4	97 6/23/22	63 6/4/22	7.55"	14.58" 2003	4.26" 6/8/22			
Calera	76	103 6/29/69	37 6/1/66	4.15"	.06" 1902	5.04" 6/12/42			
Clanton	78.5	95.8 6/22/22	61.9 6/4/22	2.13"	11.82" 1991	.90" 6/27/22			
	76	106 6/19/36	42 6/3/56	4.16"	.69" 1988	7.82" 6/26/91			
Courtland	78 M	96.5 6/25/22 M	56.2 6/20/22 M	1.91" M	M M	.80" 6/26/22 M			
	75.9	94.8 6/22/22	54.5 6/20/22	3.19"	M	м 1.75" 6/8/22			
Cullman (St. Bernard)	, 5.9 M	M	M	M	M	M			
Danatan (Danas Field)	78.8	98 6/22/22	566/20/22	1.28"	11.07" 1900	.46" 6/2/22			
Decatur (Pryor Field)	77.9	108 6/10/14	44 6/3/56	3.58"	.20" 1931	3.06" 6/4/34			
Dothan	83.4	102 6/23/22	66 6/1/22	8.19"	8.52" 1942	3.89" 6/3/22			
2011111	80.1	104 6/27/52	49 6/3/56	4.31"	1.10" 1945	3.78" 6/22/49			
Fairhope	81.1 79.2	97.5 6/18/22 100+ 6/11/54	66.36/5/22 52 6/1/84	4.91"	18.52" 1989 .71" 1977	2.95" 6/30/22 7.80" 6/9/89			
	75.1	93 6/15/22	52.76/20/22	5.94" 1.46"	10.30" 1994	.53" 6/8/22			
Gadsden	75.8	102 6/27/54	42 6/3/56	4.34"	.13" 1988	3.10" 6/25/99			
Gainesville Lock	80.1	100.6 6/25/22	63.3 6/4/22	.60"	9.56" 1983	.20" 6/2/22			
Gamesville Lock	77.2	101 6/24/77	42 6/1/84	4.07"	.61" 1988	3.49" 6/13/87			
Greensboro	79.2	98 6/22/22	62.4 6/4/22	2.01"	10.25" 1999	.77"6/27/22			
	78.9	105+ 6/29/54	41 6/1/66	3.72"	.66" 1988	5.50" 6/3/70			
Guntersville	M 75.4	M 103 6/26/88	M 44 6/4/56	M 3.85"	9.94" 1999 .19" 1988	M 4.20"+ 6/19/76			
	79	95 6/23/22	65 6/6/22	3.98"	12.90" 1983	1.42"6/9/22			
Highland Home	76.9	104+ 6/7/85	45 6/1/84	4.70"	1.22" 1971	4.30" 6/3/70			
Huntsville	80.4	99 6/22/22	59 6/4/22	1.77"	14.99" 1989	1.67" 6/7/22			
Hullisville	76.5	101 6/29/69	45 6/1/72	4.10"	.17" 1988	4.46" 6/14/69			
Mobile	84.1	102 6/23/22	68 6/5/22	3.26"	11.00" 1982	1.46" 6/29/22			
	79.3	102+ 6/29/54	49 6/1/84	5.01"	1.26" 1977	6.08" 6/20/61			
Montgomery	83.6 78.9	104 6/23/22 105 6/28/54	66 6/19/22 49+ 6/1/84	3.46" 4.13"	14.44" 1989 .33" 1979	2.63" 6/28/22 3.91" 6/28/57			
	78.7	99.2 6/22/22	55.5 6/20/22	1.19"	13.43" 1989	.74" 6/2/22			
Muscle Shoals Airport	76.5	104 6/28/52	44 6/1/72	4.90"	1.03" 1988	5.60" 6/12/92			
Puggallyilla	76.1	94.3 6/25/22	52.3 6/20/22	5.70"	12.71" 1997	2.94" 6/7/22			
Russellville	73.7	102 6/28/54	36+ 6/4/69	4.23"	.50" 1988	3.30" 6/8/94			
Scottsboro	75.5	94.9 6/22/22	53.3 6/20/22	2.25"	9.08" 1989	.86" 6/6/22			
	75.5 79.2	107+ 6/29/31 97 6/22/22	39 6/3/56	4.38" 4.12"	.65" 1988 10.32" 1989	3.72" 6/29/41 1.97" 6/25/22			
Selma	80	108 6/28/54	64.3 6/19/22 42 6/1/84	4.12 4.13"	.34" 1988	3.65" 6/25/91			
	77.5	94.4 6/15/22	58.5 6/20/22	4.41"	11.97" 1989	2.25" 6/17/22			
Talladega	77	102 6/27/54	39 6/1/72	4.64"	.32" 1988	4.60" 6/22/97			
Thomasville	78.2	97.4 6/23/22	63.3 6/5/22	4.20"	12.69" 1989	1.20" 6/28/22			
	78.7	108 6/26/30	46+ 6/1/84	4.92"	.93" 1988	3.98" 6/29/43			
Troy	79.1	97 6/23/22	63.8 6/1/22	1.72"	12.63" 1989	.57" 6/9/22			
	77.5 82.2	105 6/19/33 101 6/22/22	43 6/9/00 63 6/4/22	4.78" 4.23"	1.04" 1986 11.98" 1989	4.36" 6/4/70 1.40" 6/29/22			
Tuscaloosa	78.7	101 6/22/22	45 6/3/56	4.23 4.20"	1.22" 1988	3.41" 6/18/63			
V-II II I	74.5	92.9 6/16/22	51.9 6/20/22	3.12"	9.19" 1976	.96" 6/28/22			
Valley Head	72.2	101 6/28/52	35 6/1/66	4.33"	.54" 1988	3.08" 6/10/61			

Highest Minimum Temperature Monthly Record						
STATION	DATE	RECORD	PREV. DATE	PREV. RECORD	NUMBER OF YEARS	DIFFERENCE
CLAYTON, AL US	6/23/22	101	6/5/19	101	66	0
DAUPHIN ISLAND NUMBER 2, AL US	6/23/22	97	6/24/09	96	46	1
CLAYTON, AL US	6/24/22	101	6/23/22	101	66	0
DAUPHIN ISLAND NUMBER 2, AL US	6/24/22	98	6/23/22	97	46	1
DAUPHIN ISLAND NUMBER 2, AL US	6/25/22	99	6/24/22	98	46	1
DAOFTIIN ISLAND NOWIBER 2, AL 03	0/23/22	33	0/24/22	38	40	1
Highest Minimum Temperature Monthly Record						
HAMILTON, AL US	6/17/22	74	6/10/20	74	60	0
		79		79	74	
MOBILE REGIONAL AIRPORT, AL US	6/18/22		6/22/19			0
DAUPHIN ISLAND NUMBER 2, AL US	6/24/22	84	6/30/20	84	46	0
DAUPHIN ISLAND NUMBER 2, AL US	6/25/22	86	6/24/22	84	46	2
History Brands that are for One Brands to Brands						
Highest Precipitation for One Day Monthly Record	2 /2 /2 2		2 /2 2 /2 2			
CHILDERSBURG WATER PLANT, AL US	6/8/22	3.26	6/23/63	3.16	65	0.1
JACKSONVILLE, AL US	6/8/22	4.1	6/20/21	4.02	74	0.08
BIRMINGHAM AIRPORT, AL US	6/8/22	6.97	6/19/21	4.36	92	2.61
CHILDERSBURG WATER PLANT, AL US	6/9/22	3.86	6/8/22	3.26	65	0.6
SYLACAUGA 4 NE, AL US	6/9/22	5.64	6/7/17	2.97	67	2.67
Highest Maximum Temperature Daily Record						
DAUPHIN ISLAND NUMBER 2, AL US	6/8/22	91	6/8/08	91	46	0
DAUPHIN ISLAND NUMBER 2, AL US	6/14/22	92	6/14/16	92	46	0
HALEYVILLE, AL US	6/15/22	98	6/15/10	97	119	1
HUNTSVILLE INTNL AIRPORT, AL US	6/15/22	98	6/15/11	98	63	0
MONTGOMERY AIRPORT, AL US	6/15/22	100	6/15/63	100	74	0
DAUPHIN ISLAND NUMBER 2, AL US	6/16/22	92	6/16/10	91	46	1
GADSDEN, AL US	6/16/22	97	6/16/11	97	69	0
SELMA, AL US	6/16/22	103	6/16/52	102	125	1
SYLACAUGA 4 NE, AL US	6/16/22	96	6/16/10	95	67	1
MUSCLE SHOALS AIRPORT, AL US	6/16/22	99	6/16/52	99	81	0
DAUPHIN ISLAND NUMBER 2, AL US	6/17/22	93	6/17/13	91	46	2
ENTERPRISE 4 W, AL US	6/17/22	99	6/17/19	97	56	2
GENEVA NUMBER 2, AL US	6/17/22	97	6/17/10	96	46	1
MOULTON 2, AL US	6/17/22	96	6/17/93	95	65	1
SYLACAUGA 4 NE, AL US	6/17/22	95	6/17/07	95	67	0
MOBILE REGIONAL AIRPORT, AL US	6/17/22	98	6/17/53	98	74	0
MONTGOMERY AIRPORT, AL US	6/17/22	100	6/17/16	97	74	3
ENTERPRISE 4 W, AL US	6/18/22	99	6/18/10	99	56	0
GAINESVILLE LOCK, AL US	6/18/22	97	6/18/16	97	64	0
VERNON, AL US	6/18/22	98	6/18/07	98	65	0
MOBILE REGIONAL AIRPORT, AL US		101	6/18/53	100	74	1
	6/18/22					0
ATHENS, AL US DAUPHIN ISLAND NUMBER 2, AL US	6/21/22	96	6/21/06	96	30	-
•	6/21/22	95	6/21/09	93		2
MUSCLE SHOALS AIRPORT, AL US	6/21/22	100	6/21/64	98		2
ATHENS, AL US	6/22/22	98	6/22/06	98		0
VERNON, AL US	6/22/22	99	6/22/06	99		0
HUNTSVILLE INTNL AIRPORT, AL US	6/22/22	99	6/22/88	99		0
MOBILE DOWNTOWN AIRPORT, AL US	6/22/22	99	6/22/09	98		1
MOBILE REGIONAL AIRPORT, AL US	6/22/22	101	6/22/09	100		1
MONTGOMERY AIRPORT, AL US	6/22/22	102	6/22/06	101	74	1
MUSCLE SHOALS AIRPORT, AL US	6/22/22	102	6/22/64	100	81	2
TUSCALOOSA AIRPORT ASOS, AL US	6/22/22	101	6/22/64	101	74	0
ATHENS, AL US	6/23/22	96	6/23/12	96	30	0
CLAYTON, AL US	6/23/22	101	6/23/84	99	66	2

DAUPHIN ISLAND NUMBER 2, AL US	6/23/22	97	6/23/09	94	46	3
ENTERPRISE 4 W, AL US	6/23/22	100	6/23/15	100	56	0
JACKSON, AL US	6/23/22	99	6/23/06	99	38	0
MOBILE REGIONAL AIRPORT, AL US	6/23/22	102	6/23/09	101	74	1
MONTGOMERY AIRPORT, AL US	6/23/22	104	6/23/09	99	74	5
CLAYTON, AL US	6/24/22	101	6/24/15	99	66	2
DAUPHIN ISLAND NUMBER 2, AL US	6/24/22	98	6/24/09	96	46	2
ENTERPRISE 4 W, AL US	6/24/22	100	6/24/15	98	56	2
GENEVA NUMBER 2, AL US	6/24/22	100	6/24/98	99	46	1
JACKSON, AL US	6/24/22	99	6/24/09	98	38	1
SELMA, AL US	6/24/22	103	6/24/30	101	125	2
VERNON, AL US	6/24/22	100	6/24/12	99	65	1
DOTHAN REGIONAL AIRPORT, AL US	6/24/22	101	6/24/98	101	52	0
MOBILE REGIONAL AIRPORT, AL US	6/24/22	101	6/24/09	101	74	0
MONTGOMERY AIRPORT, AL US	6/24/22	102	6/24/88	100	74	2
CLAYTON, AL US	6/25/22	100	6/25/98	100	66	0
DAUPHIN ISLAND NUMBER 2, AL US	6/25/22	99	6/25/09	94	46	5
ENTERPRISE 4 W, AL US	6/25/22	101	6/25/98	98	56	3
JACKSON, AL US	6/25/22	99	6/25/09	97	38	2
ATHENS, AL US	6/26/22	97	6/26/16	97	30	0
DAUPHIN ISLAND NUMBER 2, AL US	6/26/22	96	6/26/78	95	46	1
GAINESVILLE LOCK, AL US	6/26/22	102	6/26/88	99	64	3
Highest Minimum Temperature Daily Record						
RUSSELLVILLE NUMBER 2, AL US	6/7/22	73	6/7/08	71	68	2
VERNON, AL US	6/7/22	73	6/7/07	71	65	2
TUSCALOOSA AIRPORT ASOS, AL US	6/7/22	75	6/7/81	74	74	1
BANKHEAD LOCK AND DAM, AL US	6/8/22	72	6/8/11	72	65	0
HAMILTON, AL US	6/8/22	71	6/8/19	69	60	2
MONTGOMERY AIRPORT, AL US	6/8/22	76	6/8/20	76	74	0
ATMORE, AL US	6/9/22	77	6/9/20	75	82	2
MOBILE DOWNTOWN AIRPORT, AL US	6/12/22	77	6/12/17	77	73	0
DAUPHIN ISLAND NUMBER 2, AL US	6/13/22	82	6/13/13	82	46	0
GUNTERSVILLE, AL US	6/13/22	74	6/13/13	73	112	1
MARION JUNCTION 2 NE, AL US	6/13/22	74	6/13/04	74	72	0
RUSSELLVILLE NUMBER 2, AL US	6/13/22	74	6/13/13	74	68	0
VERNON, AL US	6/13/22	74	6/13/10	74	65	0
MOBILE DOWNTOWN AIRPORT, AL US	6/13/22	79	6/13/15	79	73	0
BIRMINGHAM AIRPORT, AL US	6/13/22	76	6/13/81	74	92	2
MOBILE REGIONAL AIRPORT, AL US	6/13/22	78	6/13/15	76	74	2
MUSCLE SHOALS AIRPORT, AL US	6/13/22	75	6/13/58	75	81	0
BANKHEAD LOCK AND DAM, AL US	6/14/22	75	6/14/58	74	65	1
BESSEMER 3 WSW, AL US	6/14/22	73	6/14/10	73	45	0
DEMOPOLIS LOCK AND DAM, AL US	6/14/22	75	6/14/98	75	70	0
ENTERPRISE 4 W, AL US	6/14/22	76	6/14/98	76	56	0
GADSDEN, AL US	6/14/22	77	6/14/17	77	69	0
GUNTERSVILLE, AL US	6/14/22	75	6/14/90	75	112	0
HAMILTON, AL US	6/14/22	73	6/14/87	72	60	1
HEFLIN, AL US	6/14/22	71	6/14/11	71	66	0
JACKSON, AL US	6/14/22	77	6/14/98	76	38	1
MARION JUNCTION 2 NE, AL US	6/14/22	76	6/14/98	76	72	0
OPELIKA, AL US	6/14/22	73	6/14/77	72	65	1
RUSSELLVILLE NUMBER 2, AL US	6/14/22	72	6/14/16	71	68	1
SCOTTSBORO, AL US	6/14/22	73	6/14/10	73	130	0
SELMA, AL US	6/14/22	78	6/14/98	76	125	2

BIRMINGHAM AIRPORT, AL US	6/14/22	77	6/14/58	75	92	2
GUNTERSVILLE, AL US	6/15/22	76	6/15/90	75	112	1
HAMILTON, AL US	6/15/22	72	6/15/10	72	60	0
MOULTON 2, AL US	6/15/22	73	6/15/10	73	65	0
RUSSELLVILLE NUMBER 2, AL US	6/15/22	74	6/15/58	74	68	0
HUNTSVILLE INTNL AIRPORT, AL US	6/15/22	75	6/15/64	75	63	0
MUSCLE SHOALS AIRPORT, AL US	6/15/22	75	6/15/64	74	81	1
TUSCALOOSA AIRPORT ASOS, AL US	6/15/22	75	6/15/81	75	74	0
HAMILTON, AL US	6/16/22	73	6/16/04	72	60	1
HAMILTON, AL US	6/17/22	74	6/17/19	69	60	5
RUSSELLVILLE NUMBER 2, AL US	6/17/22	73	6/17/00	71	68	2
VERNON, AL US	6/17/22	76	6/17/10	73	65	3
MOBILE DOWNTOWN AIRPORT, AL US	6/17/22	78	6/17/09	78	73	0
ATMORE, AL US	6/18/22	75	6/18/18	75	82	0
HAMILTON, AL US	6/18/22	73	6/18/19	69	60	4
MOBILE REGIONAL AIRPORT, AL US	6/18/22	79	6/18/98	77	74	2
ATMORE, AL US	6/19/22	75	6/19/09	75	82	0
GENEVA NUMBER 2, AL US	6/20/22	74	6/20/03	73	46	1
MOBILE DOWNTOWN AIRPORT, AL US	6/20/22	80	6/20/09	80	73	0
BAY MINETTE, AL US	6/22/22	76	6/22/20	76	107	0
CLAYTON, AL US	6/23/22	75	6/23/69	75	66	0
DAUPHIN ISLAND NUMBER 2, AL US	6/24/22	84	6/24/19	84	46	0
ENTERPRISE 4 W, AL US	6/24/22	76	6/24/19	75	56	1
SELMA, AL US	6/24/22	77	6/24/15	77	125	0
BAY MINETTE, AL US	6/25/22	77	6/25/19	77	107	0
DAUPHIN ISLAND NUMBER 2, AL US	6/25/22	86	6/25/18	83	46	3
ENTERPRISE 4 W, AL US	6/25/22	76	6/25/19	75	56	1
HEFLIN, AL US	6/25/22	72	6/25/11	71	66	1
OPELIKA, AL US	6/25/22	73	6/25/69	72	65	1
SYLACAUGA 4 NE, AL US	6/25/22	74	6/25/18	72	67	2
ANNISTON METROPOLITAN AIRPORT, AL US	6/25/22	74	6/25/02	73	119	1
BIRMINGHAM AIRPORT, AL US	6/25/22	77	6/25/16	76	92	1
MONTGOMERY AIRPORT, AL US	6/25/22	76	6/25/52	76	74	0
ANNISTON METROPOLITAN AIRPORT, AL US	6/26/22	73	6/26/15	73	119	0
BESSEMER 3 WSW, AL US	6/27/22	72	6/27/18	72	45	0
GUNTERSVILLE, AL US	6/27/22	76	6/27/16	73	112	3
SAND MOUNT SUBSTATION, AL US	6/27/22	71	6/27/88	71	72	0
GUNTERSVILLE, AL US	6/28/22	73	6/28/16	73	112	0
Lowest Maximum Temperature Daily Record						
GENEVA NUMBER 2, AL US	6/1/22	74	6/1/99	76	46	-2
BAY MINETTE, AL US	6/30/22	79	6/30/17	81	107	-2
Lowest Minimum Temperature Daily Record						
ATHENS, AL US	6/11/22	59	6/11/19	60	30	-1
MOULTON 2, AL US	6/20/22	55	6/20/03	55	65	0

Highest Precipitation Daily Record						
RUSSELLVILLE NUMBER 2, AL US	6/3/22	2.75	6/3/89	1.19	68	1.56
DOTHAN REGIONAL AIRPORT, AL US	6/3/22	2.83	6/3/78	1.75	52	1.08
BESSEMER 3 WSW, AL US	6/8/22	3.78	6/8/78	1.17	45	2.61
CAHABA PUMP HOUSE, AL US	6/8/22	4.5	6/8/21	3.54	40	0.96
CALERA, AL US	6/8/22	3.81	6/8/78	2.55	121	1.26
CHILDERSBURG WATER PLANT, AL US	6/8/22	3.26	6/8/01	0.95	65	2.31
GUNTERSVILLE, AL US	6/8/22	4.22	6/8/13	2.45	117	1.77
HALEYVILLE, AL US	6/8/22	2.8	6/8/14	2.2	119	0.6
JACKSONVILLE, AL US	6/8/22	4.1	6/8/78	1.58	74	2.52
SYLACAUGA 4 NE, AL US	6/8/22	2.13	6/8/01	1.5	67	0.63
BIRMINGHAM AIRPORT, AL US	6/8/22	6.97	6/8/78	1.69	92	5.28
CHILDERSBURG WATER PLANT, AL US	6/9/22	3.86	6/9/01	2.3	65	1.56
SYLACAUGA 4 NE, AL US	6/9/22	5.64	6/9/01	1.95	67	3.69
BESSEMER 3 WSW, AL US	6/17/22	1.7	6/17/97	1.24	45	0.46
ANNISTON METROPOLITAN AIRPORT, AL US	6/17/22	1.46	6/17/03	1.46	119	0
BAY MINETTE, AL US	6/26/22	1.92	6/26/23	1.85	108	0.07
TUSCALOOSA AIRPORT ASOS, AL US	6/26/22	0.95	6/26/61	0.9	74	0.05
DOTHAN REGIONAL AIRPORT, AL US	6/29/22	1.54	6/29/02	1.03	52	0.51

CoCoRAHS

Community Collaborative Rain, Hail and Snow Network (CoCoRAHS)											
	June 2022										
						Normal June					
	Ave. Total Precip.	# Stations		Ave. Total Precip.	#Stations	Precipitation*					
Autauga	3.78	1	Houston	2.83	4		5.20				
Baldwin	4.61	34	Jackson	3.29	5	Alberta	4.36				
Barbour	3.89	1	Jefferson	5.89	18	Alex City	4.45				
Bibb	3.22	1	Lamar	2.43	1	Aliceville	4.88				
Blount	4.36	4	Lauderdale	1.91	9		5.30				
Bullock	n.a.	0	Lawrence	1.65	4	Ashland	4.35				
Butler	3.50	1	Lee	2.65	6	Athens	4.69				
Calhoun	5.07	2	Limestone	1.34	10	Bay Minette	6.46				
Chambers	n.a.	0	Lowndes	n.a.	0	Bessemer	4.51				
Cherokee	n.a.	0	Macon	n.a.	0	Billingsly	3.39				
Chilton	1.97	1	Madison	2.26	22	Centreville WSN					
Choctaw	2.34	2	Marengo	n.a.	0	Chatom	4.71				
Clarke	4.97	3	Marion	2.57	1	Claiborne L&D	4.10				
Clay	9.46	1	Marshall	4.73	11	Clayton	5.08				
Cleburne	n.a.	0	Mobile	2.10	23	Dauphin Isl.	5.14				
Coffee	n.a.	0	Monroe	2.20	3	Elba	5.70				
Colbert	1.84	7	Montgomery	3.10	4		4.60				
Conecuh	n.a.	0	Morgan	2.66	6		5.52				
Coosa	n.a. 6.09	0	Perry	n.a.	0	Fayette Geneva 2	4.92				
Covington		0	Pickens	n.a.	0	Geneva 2 Greenville	5.79				
Crenshaw Cullman	n.a. 4.69	3	Pike Randolph	n.a. 1.74	1	Haleyville	5.00 4.83				
Dale	4.69 n.a.	0	Russell	1.74	2	Hamilton 3S	4.83				
Dallas	1.57	1	St. Clair	4.61	6	Heflin	4.93				
DeKalb	2.17	7	Shelby	7.57	15	Hurtsboro	3.49				
Elmore	2.92	4	Sumter	n.a.	0	Jasper	4.87				
Escambia	7.14	2	Talladega	6.25	3	Lafayette	4.18				
Etowah	3.45	3	Tallapoosa	5.63	1	Livingston	4.48				
Fayette	1.97	2	Tuscaloosa	2.04	5	Melvin	1.73				
Franklin	n.a.	0	Walker	6.13	2	Milstead	4.34				
Geneva	n.a.	0	Washington	2.90	1	Moulton	4.40				
Greene	n.a.	0	Wilcox	2.52	2	Oneonta	4.67				
Hale	n.a.	0	Winston	3.49	2	Perryville	4.08				
Henry	n.a.	0				Plantersville	3.95				
						Rock Mills	5.46				
						Rockford	3.82				
						Sylacauga	4.25				
						Union Springs	5.22				
						Uniontown	3.81				
						Vernon	4.53				
						Warrior L&D	4.07				
						Wetumpka	4.22				

Alabama State Climatologist

John R. Christy

Alabama State Climatologist

The University of Alabama

in Huntsville

christy@nsstc.uah.edu

256-961-7763

Assistant State Climatologist

Robert Junod

The University of Alabama in Huntsville

rjunod@nsstc.uah.edu

256-961-7743

Associate State Climatologist

Lee Ellenburg

The University of Alabama in Huntsville

wleoooo1@uah.edu

256-961-7498

For questions, please contact:

alabama.climate@nsstc.uah.edu http://nsstc.uah.edu/alclimatereport